CHAPTER FOUR:

SOCIAL PROFILE

4.1 PRESENT STATUS OF WELL-BEING

4.1.1 HEALTH

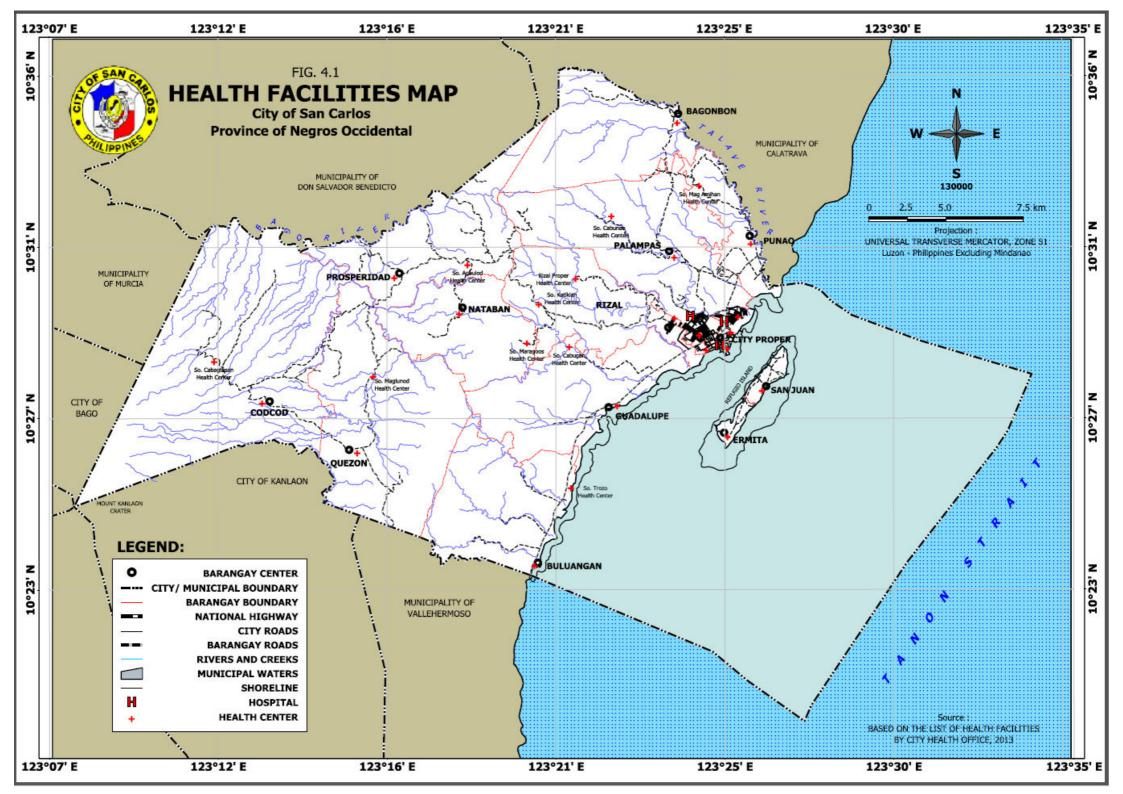
Facilities and Services

The Health Sector of the City is overseen by two (2) health facilities, which are owned and operated by the City Government. These are the City Health Office (CHO) and the San Carlos City Hospital (SCCH). These are supported by several privately-owned health care facilities. The health facilities map of San Carlos is presented in **Figure 4.1**.

• City Health Office

The CHO is located along Carmona Street and is occupying its own building. Its Main Health Center has complete laboratory to undertake services like sputum examination, CBC with platelet, urinalysis, gram staining, fasting blood sugar (FBS), fecalysis, skin slit smear, dental services as well as outpatient medical services. The facility is a certified "Sentrong Sigla," issued by the Department of Health (DOH), and is accredited by Philhealth as a Primary Care Benefit Provider. The following is an enumeration of the facilities and services at the Main Health Center:

- 1. Medical Consultation (OPD)
- 2. Laboratory Services/Procedures:
 - a) Sputum Examination
 - b) Stool Examination
 - c) CBC
 - d) Urinalysis
 - e) Fecalysis
 - f) Blood Typing
 - g) Platelet Count
- 3. Family Planning Counseling Services
- 4. Dental Health Services
- 5. Pre-Marital Counseling
- 6. Mental Health Program
- 7. Community Based Rehabilitation Program
- 8. TB DOTS Services
- 9. Leprosy Services
- 10. STI/HIV AIDS (Hygiene Check-up)
- 11. Blood Donation Program
- 12. Anti- Rabies Program



The CHO's manpower complement is composed of the following:

Personnel	No.
Physician	2
Dentist	2
Medical Technologist	2
Nurses	10
Pharmacist	1
Midwives	31
Statistician	2
Sanitation Inspectors	7
Administrative Personnel	14
Drivers	2
Cemetery Caretakers	2
HEPO	1
Total Personnel	76

TABLE 4.1: NUMBER OF PERSONNEL, CHO

Source: City Health Office

The CHO's mandate is on the preventive aspects of public health delivery system. It has twenty eight (28) rural health centers evenly distributed both in urban and rural barangays of the City. All six Poblacion barangays have their respective rural health centers. The other health centers are located at the following:

- Bagonbon

-

- Guadalupe
- Buluangan
- San Juan
- Ermita
- Rizal (Algers)
- Nataban

ProsperidadQuezon

Codcod

- Palampas

- Punao

-

Rizal Proper, Brgy. RizalSo. Maragoos, Brgy. Nataban

- So. Trozo, Brgy. Buluangan

So. Katiklan, Brgy. Rizal

- So. Agbulod, Brgy. Prosperidad

- So. Cabugan, Brgy. Guadalupe

- So. Maglunod, Brgy. Quezon
- So. Cabagtasan, Brgy. Codcod
- So. Mag-amihan, Brgy. Punao
 - So. Cabuano, Brgy. Palampas
- These provide the following services:
 - 1. Family Planning Services
 - 2. Pre-Natal/Post Natal
 - 3. TB Program
 - 4. Diarrhea Prevention Control
 - 5. Acute Respiratory Infection Control
 - 6. Nutrition
 - 7. Birthing Services
 - 8. Immunization Services
 - 9. Maternal and Child Care Services
- San Carlos City Hospital

San Carlos City Hospital started from a puericulture unit under the CHO. It was initially approved to operate as ten (10) bed-capacity clinic. In 1963, the authorized capacity was increased to

twenty-five (25) bed-capacity. In 1975, the hospital was separated from the CHO and was licensed as a primary to secondary hospital with a fifty (50) bed capacity.

SCCH is the only government hospital in the City and is entirely locally funded. It serves patients not only from San Carlos City but also from neighboring towns and cities like Calatrava, Toboso and Escalante in the north as well as Vallehermoso, Guihulngan and Canlaon from the south.

The hospital caters to patients in surgical, obstetrics and gynecology, general, pediatrics, anesthetic and dental medicine. It has seven (7) Medical Specialists and six (6) Medical Officers.

A new site is now being constructed in Barangay Palampas to cope with the increased number of admissions. The existing city hospital had an occupancy rate of 23% in 2011 and the estimated budget for 2012 was \$67,886,730.00.

Experienced personnel are assigned in key areas. There are 74 regular employees; 24 from the Administrative Section; 37 from Nursing Service; 5 from Laboratory; 3 from X-ray; 1 Nutritionist-Dietitian and 4 from the Pharmacy. There are 95 job order employees.

• Privately-owned Health Care Facilities

The most notable of these is the 50-bed secondary grade San Carlos Doctor's Hospital located in Barangay I. The hospital has the following facilities: outpatient department, emergency room, pharmacy, laboratory, x-ray, ultrasound, operating room and delivery room.

There are also several private medical and dental clinics and pharmaceutical stores.

Health Profile

• Ten (10) Leading Causes of Morbidity (All Ages)

The top leading causes of morbidity in 2011 were all associated with the respiratory system. These are acute rhinitis (inflammation of the mucous membrane of the nose), acute upper respiratory tract infection (those affecting the nose, paranasal sinuses, pharynx, and larynx) and acute bronchitis (inflammation of the airways in the lungs). The same pattern may also be observed in 2010 reports. The following table presents the ten leading causes of morbidity for all ages in 2010 and 2011.

2010						2011				
	CASE	NO.	RATE			CASE	NO.	RATE		
1	Coryza	1,290	8.94		1	Acute Rhinitis	1,783	14.7		
2	Upper Urinary Tract Infection	1,166	8.08		2	Acute Upper Respiratory Tract Infection	1,530	12.6		
3	Bronchitis	894	6.82		3	Acute Bronchitis	556	4.59		
4	UTI	848	5.88		4	Acute Gastroenteritis	494	4.08		
5	Hypertension	474	3.34		5	Genito Urinary Tract Infection	449	3.71		
6	Pneumonia	474	3.28		6	Myalgia	345	2.85		

TABLE 4.2: TEN LEADING	CAUSES OF MORBIDITY ,	ALL AGES (2010, 2011)

7	Myalgia	385	2.67	7	P
8	Gastritis	371	2.57	8	C
9	Angina Pectoris	317	2.2	9	۷
10	Wound	284	1.97	10	l

7	Pneumonia	325	2.86
8	Dog bite	233	1.92
9	Wound	189	1.56
10	Influenza	178	1.47

Source: City Health Office

• Ten (10) Leading Causes of Mortality (All Ages)

Cardiovascular disease, pneumonia, septicemia and were consistently the leading causes of mortality in 2010 and 2010. The following table presents the top ten leading causes of mortality in the City in 2010 and 2011.

	2010					2011	
	CASE	NO. RATE CASE		NO.			
1	Cardiovascular	192	1.33		1	Cardiovascular	200
2	Pneumonia	129	0.89		2	Pneumonia	190
3	Septicemia	71	0.44		3	Septicemia	48
4	Accidents	32	0.22		4	Accidents	27
5	Malignancy	25	0.17		5	Malignancy	24
6	РТВ	18	0.12		6	Renal Disease	17
7	Renal Disease	16	0.11		7	Bleeding peptic ulcer	15
8	Nutritional Disease	16	0.11		8	Liver Disease	14
9	Bleeding peptic ulcer	15	0.10		9	COPD	14
10	COPD	13	0.09		10	РТВ	10

TABLE 4.3: TEN LEADING CAUSES OF MORTALITY, ALL AGES (2010, 2011)

Source: City Health Office

Nutritional Status

Only 14.6% of children aged 0 - 71 months were determined below normal weights or malnourished. This is due to the CHO's close monitoring and monthly weighing of children, health education to mothers, milk feeding program, supplemental feeding and other interventions. Barangay VI, V and Buluangan had the highest prevalence rates of underweight children.

		Underweight PS							
Rank	Barangay	BNVL	BN	Total	Actual PSW	Prevalence Rate			
1	VI	2	254	251	871	28.8			
2	V	1	115	116	629	18.4			
3	Nataban	6	61	67	381	17.59			
4	Buluangan	19	128	147	1,009	14.5			
5	Prosperidad	5	35	40	345	11.5			
6	Bagonbon	0	88	88	929	9.47			
7	Ermita	4	22	26	277	9.3			

TABLE 4.4: UNDERWEIGHT CHILDREN BY BARANGAY (2011)

 RATE

 1.65

 1.57

 0.39

 0.22

 0.19

 0.14

 0.12

 0.11

0.11

0.08

8	Guadalupe	7	87	94	1156	8.13
9	Codcod	0	80	80	903	8.8
10	San Juan	8	15	23	290	7.93
11	IV	3	5	8	101	7.9
12	Palampas	0	54	54	688	7.85
13	Rizal	0	25	25	317	7.8
14	Ш	3	32	35	553	6.3
15	Quezon	2	36	38	1,243	3.05
16	П	0	25	25	1,126	2.2
17	Punao	8	45	53	443	0.1
18	1	7	87	94	1,485	0.06
	TOTAL	75	1,189	1,264	12,746	9.92

• Other Health Statistical Data

The following table presents selected health indicators in the City:

	Health Indicator	2010	2011
1.	Total number of births	2,338	2,204
2.	Total number of deaths	588	637
3.	Total number of Infants deaths (under 11 mo. Old)	9	10
4.	Total number of maternal death	1	0
5.	Total number of neo-natal death (1 27 days old)	5	14
6.	Total number of death (50 yrs old)	356	460
7.	Total number of deaths w/ medical assistance	382	412
8.	Birth rate	16.2%	18.2%
9.	Death rate	4.0%	5.2%
10.	Infant mortality rate	15.3%	9.5%

 TABLE 4.5:
 SELECTED HEALTH INDICATORS

Source: City Health Office

•••••	 			 	 	 	
4.1.	SOCIAL	WELFA	IRE				

The Social Welfare of the citizens of San Carlos City is being managed by the City Social Welfare and Development Office (CSWDO). The main objective of the CSWDO is to provide a comprehensive program of social services designed to enhance the social and economic development of individuals, groups and families particularly the most disadvantaged, the economically needy, the socially needy and the handicapped, to obtain a more meaningful, productive and satisfying way of life and ultimately enable them to become self-reliant and participate in national development.

In providing enough for those who have none, the programs of the CSWDO are guided mainly by the principle of human dignity and the rights of self- determination. To be able to carry out its vital task, the office draws its financial, material and human resources mainly from the local government and also from the national government, non-government organizations and the private sector involved in welfare work.

Social Welfare Programs and Services

- Family and Community Welfare Program
 - Parent Effectiveness Service (PES)

To help parents and parents' substitutes assume the major educational role in their children's' rearing and development, PES sessions have been conducted in Barangays Buluangan, Punao and Guadalupe here there were 110 participants. The following table presents information on the number of PES graduates by barangay from 2009 to 2011.

		NUI	MBER OF GRADU	ATES
BARANGAYS	SITIO	2009	2010	2011
	Hunob	27		
	Proper	29		
Duluencen	Adlawan	24		
Buluangan	Hunob	27		
	Mabato		34	
	Proper		27	
Duran	Hagonoy		32	
Punao	Hagonoy		28	
Nataban				34
Codcod	Cabagtasan			35
Punao				25
Brgy. V	Норе			53
Cuadaluna	Florida		16	22
Guadalupe	San Antonio		10	
Brgy. VI	Pantalan		15	
Brgy. III	Miniwharf			23

TABLE 4.6: PARENT EFFECTIVENESS SERVICE (2009-2011)

Source: City Social Welfare & Development Office (CSWDO)

- Pre-Marriage Counseling Service (PMC)

Pre-Marriage Counseling sessions are conducted every Friday afternoon for those intending to get married and whose ages are 24 years old and below. This is usually done as a group. However, when one's partner is a foreigner, a separate session is done where additional topics are discussed like understanding cultural differences. The office has three (3) counselors; one is already accredited while the other two are still on process.

In 2009, the office served 496 couples in this program. The number increased to 698 couples in 2010, then decreased to 473 in 2011.

- Social Services to Solo Parents

The Solo Parents Welfare Act of 2000 was enacted in order to develop a comprehensive program for solo parents and their children to be carried out by various government agencies

and other related non-government organizations. Some of the cases in the City are mothers and fathers who are government employees while others are single parents.

The table below shows the number of enrollees to the program from 2009 to 2011. The year 2011 recorded as the highest number of enrollees with 18 females and three males or a total of 21 enrollees. These enrollees were given the following services: (1) Issuance of Solo Parent ID, (2) Counseling; and (3) Referral to other agencies.

TABLE 4.7: ENROLLMENT TO SOCIAL SERVICES OF SOLO PARENTS (2009-2011)

2009		20	10	2011		
FEMALE	MALE	FEMALE	MALE	FEMALE	MALE	
11	4	9 2 18		3		

Source: City Social Welfare & Development Office (CSWDO)

- Women Welfare Program
 - Enhancement on Women

To provide opportunities for the enhancement of disadvantaged women, sessions on social skills development, maternal and child care, early childhood disorders and growth monitoring and promotion of nutrition, environmental sanitation and community participation help disadvantaged women in enhancing themselves as members of the family and community. Sessions are composes of six modules and are conducted to women groups.

TABLE 4.8: PARTICIPANTS TO WOMEN WELFARE PROGRAM, BY BARANGAY			
(2009-2011)			

Barangays	Sitio	Number of Particip20092010		ants
Barangays	5100			2011
Guadalupe	San Antonio	33		
Ermita	Iligan		28	
Quezon	Proper			33
Guadalupe	Proper			31

Source: City Social Welfare & Development Office (CSWDO)

- Women Protective Custody

This program was created in order to provide an environment to uphold, enhance and promote the total well-being of the disadvantaged women and children. This is followed by a service of counseling and family therapy. The program's objectives are:

- a. to provide immediate/temporary shelter and care to women in especially difficult circumstances and to sexually abused and exploited children;
- b. to provide proper assessment and diagnosis in order to effect efficient referral and follow up services; and
- c. to provide the necessary intervention/services while under the CSWDO's custody
- Child and Youth Welfare Program
 - Day Care Service Program

Day Care Service is an arrangement whereby a Day Care Worker provides supplemental parental care to the child who may be abandoned during part of the day where parents cannot attend to the needs of the child, or the child may be neglected or abused. Part of the program is working with parents to capacitate them as partners in the care and development of the young children, and in the maintenance of the Day Care Center. The following table presents the number of enrollment in the City's day care centers from 2009 to 2012.

Year	Number of Children Served
2009	2,438
2010	2,583
2011	2,924
2012	3,818

TABLE 4.9: DAY CARE SERVICE ENROLLMENT (2009-2012)

Source: City Social Welfare & Development Office (CSWDO)

- Feeding Program for Malnourished Children

Supplemental feeding is to correct the state of malnutrition of underweight preschool children of low income families through milk feeding and food supplement. Regular feeding is being conducted in 72 Supplemental Feeding centers in all 18 Barangays. These involve feeding solid food and fresh carabao's milk.

- Child Protective Custody

A social worker or police officer can place a child into protective custody if they believe immediate action is needed to protect a child from abuse or neglect or if a child's health or welfare is in danger. These children are temporarily placed at the Women and Children's Crisis Center.

- Children in Conflict with the Law (CICL)

In accordance with Republic Act No. 9344 or the Juvenile Justice and Welfare Act of 2006, the City has a Guidance Center for Minors located at the Reclamation area. The center serves as shelter for Children in Conflict with the Law (CICL). The approach towards these children is through rehabilitation rather than punishment in line with the government's thrust towards the reintegration of youthful offenders into the mainstream of society.

The City provides a package of rehabilitation services through its residential care facilities. These services include psycho-social care, health, recreational and spiritual enhancement:

- a. Legal protection for CICL
- b. Counseling Services / Family therapy
- c. Assist court hearings

The following table presents information on the number of reported cases involving CICLs from 2009 to 2011.

Nature of Offense	2	009	2(010	2()11
	Male	Female	Male	Female	Male	Female
Alarming Scandal			15		7	2
Carnapping			1			
Homicide			2			
Illegal Gambling			4		4	
Illegal Possession of Bladed Weapons and Firearms	11		10		18	
Malicious Mischief	2				3	
Murder (Attempted murder)			3		1	
Parricide					1	1
Physical Injuries	10	2	19	1		1
Rape	1		2		1	
Robbery	7		5		7	
Shoplifting	11	1	13	12	11	3
Sling Shot	1					
Sniffing Volatile Substance (Violation of RA 9165)	21				1	
Theft	72	5	50	4	65	2
Threat			1		1	
Trespass to Dwelling	1	1			1	
Vandalism			1			
Subtotal	137	9	126	17	121	9
TOTAL	1	.46	1	43	1	30

TABLE 4.10: NUMBER OF CASES, CICL (2009-2011)

Source: City Social Welfare & Development Office (CSWDO)

The following table presents information on the number of CICLs in custody from 2009 to 2011.

Date	October 31, 2008 to	April 1, 2009 to	April 1, 2010 to
	March 31, 2009	March 31, 2010	March 31, 2011
Number of CICL	16	65	49

Source: City Social Welfare & Development Office (CSWDO)

- Implementation of Curfew for Minors

The Curfew for Minors per Ordinance No. 09-01 was implemented on March 12, 2009. The Ordinance was complemented with a Curfew Center to serve as a temporary shelter of curfew violators. Curfew violators are given lectures, made to do various activities as designed by the CSWD, and are made to undergo therapy, spiritual upliftment sessions and supervised table games before they are turned over to their parents or guardians. In the case of repeat offenders, the same procedures are applied and, in addition, they are required to give community service like street cleaning at designated public places and other tasks.

Records show that, as of September 2009, the number of minors apprehended was 121 wherein 36 are school children and 85 were out of school.

Female	Male	New	Repeat Offender
	2	009	
21	100	100	10
1	21	109 12	
	2	010	
17	107	106	10
1	24	- 106 18	
2011			
25	131	117	20
1	56	117 39	

TABLE 4.12: IMPLEMENTATION OF CURFEW FOR MINORS (2009 - 2011)

Source: City Social Welfare & Development Office (CSWDO)

- Unlad Kabataan Program through Organization of Pag-asa Youth Association of the Philippines (PYAP)

The various Pag-asa Youth Associations in the City is composed of 2,480 out of school/in school youth and youth with disabilities ages 15-24 years old.

- Children's Programs and Activities

These include the Special Program for Employment of Students (SPES) where children are initiated on employment activities. These include clean up drives, survey of Overseas Filipino Workers (OFWs), tree planting activities, literacy musical activities, medical mission, capability building programs, sports development program, etc.

• Healthy Start Project

This program is not just a community-oriented initiative that provides services to at-risk families but also focuses on the development of a child between 0-3 years old in such at-risk household. The Program engages the whole family. Of the total enrolled families, there is 100% immunization of Healthy Start Babies. The City sustained the project by appropriating **₱**561,960.00 per year under the Country Program for Children. The following table presents information on the number of families involved in the Healthy Start Project from 2009 to 2011.

Year	Brgy. Rizal	Brgy. VI	Total
2009	96	9	105
2010	87	9	96
2011	91	15	106

 TABLE 4.13: NUMBER OF PARTNER FAMILIES (2009-2011)

Source: City Social Welfare & Development Office (CSWDO)

• Programs for Senior Citizens

There are a number of programs that the City has implemented for the care of Senior Citizens. In accordance with Republic Act No. 9994 or the Expanded Senior Citizen's Act of 2012, the CSWDO assists the Office of Senior Citizens Affairs in its services particularly in the processing of the Local Identification Card. For the year 2011, the office has issued a total of 948 IDs. A total of 4,758 Senior Citizens had been issued with IDs since 1990.

Burial assistance is also extended to families of the next kin who facilitate the burial processes of the senior citizen holder. The City has allocated an amount of ₱3,000.00 per member. The following table presents information on the number of beneficiaries of the said program from 2009 to 2011.

TABLE 4.14: BURIAL ASSISTANCE DISTRIBUTION (2009-2011)

2009		2010		2011	
Male	Female	Male	Female	Male	Female
68	43	57	56	75	65
TOTAL	= 112	TOTAL	= 113	TOTAL	. = 140

Source: City Social Welfare & Development Office (CSWDO)

• Programs for Persons with Disabilities

There are a total of 384 persons with disability (PWD) enrolled at the Nabinkalan Association of Persons with Disability. They are entitled to the following programs and services:

- Disability prevention
- Assistance for physical restoration for disabled persons
- Survival communication skills development for disabled person
- Self-enhancement service for disabled persons
- Social enhancement for disabled person
- Family Care
- After-care and follow-up services
- Substitute family care
- Referral
- Emergency Assistance Program

Services ranging from financial assistance and emergency relief food are rendered by the City Government to meet the most urgent needs of distressed individuals facing crisis and multifarious problems.

• Medicare Para sa Masa Program

A total of 8,943 qualified indigents from the 18 barangays of the City were enrolled under the Sponsored Program of Philhealth amounting to \pm 5,365,800.00.

- Other Programs and Services (Best Practices)
 - Mobile Education for Street Children

This program was implemented on January 25, 2010 to address the problem of street children by bringing the school to them if they are not able to attend school. Social Welfare Workers hold informal classes for these children from Monday to Friday, every afternoon at the City Public Plaza for two and a half hours. They conduct sessions using audio-visual equipment and other child-friendly educational materials. The City Government has provided a multi-cab intended for the project in order to reach out to other children in other places where they used to stay like Gaisano Capital Ground or at San Carlos Public Transport Terminal to ensure the speedy delivery of basic social services to these children. The following table presents the number of street children enrolled in the said program during school years 2010-2011 and 2011-2012.

TABLE 4.15: NUMBER OF STREE	T CHILDREN ENROLLED BY Y	EAR, SY 2010 - 2011 & 2011 - 2012
THELE HES. NORIBLE OF STREET		Lind, of 2010 2011 doll 2012

SY 2010-2011		SY 2011-2012	
Male	Female	Male	Female
20	26	27	29

Source: City Social Welfare & Development Office (CSWDO)

- "Bida Best ka Bata" Project

This program was launched on December 8, 2011 and it addresses youth offenders or CICL in the City. This program promotes the four rights of children: survival, development, protection and participation. The minors are gathered every day, fed, given informal education, values formation and skills training and provided with restorative care including peer counseling. At present, twenty (20) CICLs with different cases have been gathered.

- Pantawid Pamilyang Pilipino Program (4P's)

The Pantawid Pamilyang Pilipino Program (4 Ps) has 6,601 beneficiaries in all 18 barangays. This is a poverty reduction and social development strategy of the national government that provides conditional cash grants (CCT) to extremely poor households to improve their health, nutrition and education particularly those of children aged 0 to 14 years old.

4.1.3	EDUCATION

The Schools Division of San Carlos City was established on July 1, 1960 by virtue of Republic Act No. 2643. It is one of the seventeen (17) Schools Divisions of Region VI- Western Visayas and is also one of the high-performing divisions in terms of basic education.

Addressing the educational needs of its populace, the Division is composed of five (5) elementary school districts with fifty-nine (59) elementary schools, five (5) national high schools and seventeen (17) private schools. The latter is composed of nine (9) pre-schools, two (2) elementary with pre-schools and six (6) secondary schools. There are also four (4) colleges, one (1) computer vocational school and one (1) technical-vocational (Tech-voc) with TESDA accreditation.

The Offices of the six (6) School Districts, including public secondary schools, are found in the City with one central school. One district is composed of seven (7) to sixteen (16) schools comprising different far-flung schools in the mountain and three (3) island schools.

Educational Attainment and Literacy Rate

The national Literacy Rate is 93.4% according to the 2007 figures estimated by UNESCO Institute for Statistics in September 2008. In the case of San Carlos City, it is 94.06% which is slightly above the national average. The following table presents some of the indicators in education in San Carlos.

Indicator	School Year				
indicator	2009-2010	2010-2011	2011-2012		
National Achievement Test (NAT) Rate	66.07%	63.53%	73.67%		
Drop-out Rate	5.86%	5.03%	4.50%		
Survival Rate (Elementary)	47.14%	46.97%	49.92%		
Survival Rate (Secondary)	67.75%	58.94%	61.24%		
Completion Rate	58.38%	53.28%	60.47%		
Literacy Rate			94.06%		

TABLE 4.16: ACCESS TO EDUCATION

Source: DepEd, Division of San Carlos City

School-age population and Participation Rate, by level (elementary, secondary, tertiary)

There were about 20,880 students enrolled at the elementary level and 5,546 at the secondary level in school year 2011 - 2012. Key indicators at both levels are presented in the following tables:

Schools	Enrolment Data	Cohort Survival	Promotion Rate	Repetition Rate	Drop-out Rate	Transition Rate	Completion Rate	Retention Rate	Graduation Rate
District I	5,355	56.01	90.48	5.79	2.97	92.7	54.26	89.94	98.87
District II	3,554	49.36	89.64	6.72	4.83	91.42	47.04	81.08	96.77
District III	5,297	44.91	92.96	6.24	5.17	91.15	41.13	85.13	99.82
District IV	2,501	58.08	88.32	8.45	3.77	93.25	56.13	87.76	97.62
District V	4,173	41.26	88.89	6.51	5.74	91.54	40.37	86.71	98.52
Total	20,880	49.92	90.06	6.74	4.50	92.01	47.79	86.12	98.32

TABLE 4.17: PERFORMANCE INDICATORS, ELEMENTARY (SY 2011-2012)

Source: DepEd, Division of San Carlos City

Schools	Enrolment Data	Cohort Survival	Promotion Rate	Repetition Rate	Drop-out Rate	Transition Rate	Completion Rate	Retention Rate	Graduation Rate
Bagonbon NHS	394	64.68	96.19	0.48	3.03	80.15	65.57	90.12	98.91
Don Carlos NHS	1,271	62.62	86.7	3.05	6.5	88.97	56.67	86.64	98.13
Julio Ledesma NHS	2,582	69.35	91.52	4.02	5.3	100	59.92	84.22	96.63

Quezon NHS	943	59.26	90.8	3.1	3.89	100	61.23	86.02	95.45
Sipaway NHS	356	50.28	74.72	10.87	5.79	100	58.98	78.02	100
Total	5,546	61.24	87.99	4.30	4.90	93.82	60.47	85.00	97.82

Source: DepEd, Division of San Carlos City

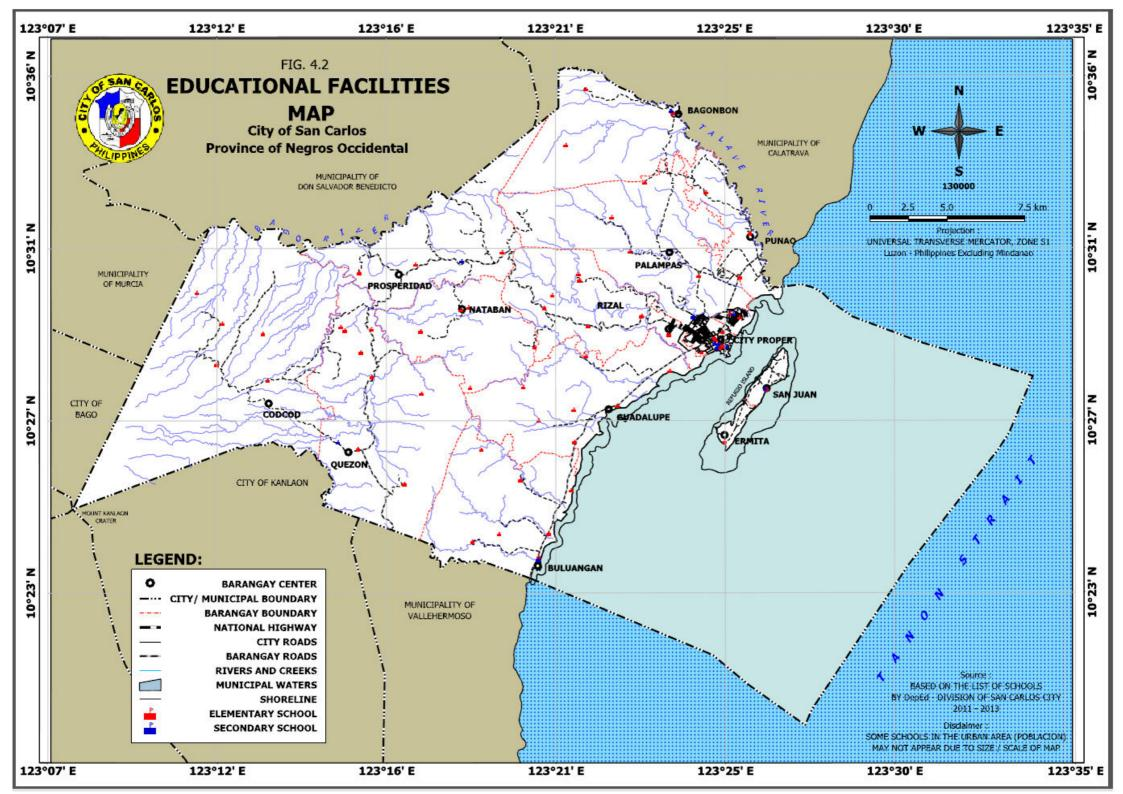
Number and location of schools, by level, public and private

There are a total of fifty-nine (59) public elementary schools under the supervision of the DepEd Division of San Carlos City. The location of educational facilities is shown in **Figure 4.2**.

The breakdown of schools per district is the following:

- District I 15
- District II 11
- District III 16
- District IV 7
- District V 10

The names and location of schools per district are shown in the table below:



Ramon Magsaysay Elementary SchoolAzcona St., San Carlos City, Neg. Occ.Ansulag E/SBrgy. Rizal, San Carlos City, Neg. Occ.Binone E/SBrgy. Nataban, San Carlos City, Neg. Occ.Camaniangan E/SBrgy. Punao, San Carlos City, Neg. Occ.Don Juan E/SBrgy. Punao, San Carlos City, Neg. Occ.Ermita E/SBrgy. Ermita, San Carlos City, Neg. Occ.Greenville E/SBrgy. Rizal, San Carlos City, Neg. Occ.Maragoos E/SBrgy. Rizal, San Carlos City, Neg. Occ.Mataban E/SBrgy. Rizal, San Carlos City, Neg. Occ.Nabataan E/SBrgy. Rizal, San Carlos City, Neg. Occ.San Juan E/SBrgy. Nataban, San Carlos City, Neg. Occ.SoFAzcona St., San Carlos City, Neg. Occ.SoFAzcona St., San Carlos City, Neg. Occ.CVGSMSYlagan St., San Carlos City, Neg. Occ.Gigalaman E/SBrgy. Rizal, San Carlos City, Neg. Occ.Gigalaman E/SBrgy. Guadalupe, San Carlos City, Neg. Occ.Guadalupe E/SBrgy. Guadalupe, San Carlos City, Neg. Occ.Prosperidad E/SBr	SCHOOL NAME	LOCATION			
Ansulag E/SBrgy. Rizal, San Carlos City, Neg. Occ.Binone E/SBrgy. Nataban, San Carlos City, Neg. Occ.Camaniangan E/SBrgy. Rizal, San Carlos City, Neg. Occ.Don Juan E/SBrgy. Punao, San Carlos City, Neg. Occ.Ermita E/SBrgy. Punao, San Carlos City, Neg. Occ.Greenville E/SBrgy. Rizal, San Carlos City, Neg. Occ.Maragoos E/SBrgy. Rizal, San Carlos City, Neg. Occ.Maragoos E/SBrgy. Rizal, San Carlos City, Neg. Occ.Nabataan E/SBrgy. Rizal, San Carlos City, Neg. Occ.San Juan E/SBrgy. Rizal, San Carlos City, Neg. Occ.SoFAzcona St., San Carlos City, Neg. Occ.SoFScoma St., San Carlos City, Neg. Occ.SoFBrgy. Rizal, San Carlos City, Neg. Occ.SoFBrgy. Rizal, San Carlos City, Neg. Occ.SoFBrgy. Guadalupe, San Carlos City, Neg. Occ.Galalupe E/SBrgy. Guadalupe, San Carlos City, Neg. Occ.Gigalaman E/SBrgy. Guadalupe, San Carlos City, Neg. Occ.Guadalupe E/SBrgy. Guadalupe, San Carlos City, Neg. Occ.Handalago E/SBrgy. Prosperidad, San Carlos City, Neg. Occ.Pano-olan E/SBrgy. Prosperidad, San Carlos City, Neg. Occ.San Jose E/SBrgy. Prosperidad, San Carlos City, Neg. Occ.San Jose E	Dist	rict I			
Binone E/SBrgy. Nataban, San Carlos City, Neg. Occ.Camaniangan E/SBrgy. Rizal, San Carlos City, Neg. Occ.Don Juan E/SBrgy. Punao, San Carlos City, Neg. Occ.Ermita E/SBrgy. Ermita, San Carlos City, Neg. Occ.Greenville E/SBrgy. Rizal, San Carlos City, Neg. Occ.Maragoos E/SBrgy. Rizal, San Carlos City, Neg. Occ.Medina E/SBrgy. Rizal, San Carlos City, Neg. Occ.Nabataan E/SBrgy. Rizal, San Carlos City, Neg. Occ.Nabataan E/SBrgy. Rizal, San Carlos City, Neg. Occ.Nabataan E/SBrgy. Rizal, San Carlos City, Neg. Occ.Nataban E/SBrgy. Rizal, San Carlos City, Neg. Occ.San Juan E/SBrgy. Rizal, San Carlos City, Neg. Occ.SoFAzcona St., San Carlos City, Neg. Occ.SoFSan Carlos City, Neg. Occ.CVGSMSYlagan St., San Carlos City, Neg. Occ.Cabugan E/SBrgy. Guadalupe, San Carlos City, Neg. Occ.Gigalaman E/SBrgy. Frosperidad, San Carlos City, Neg. Occ.Guadalupe E/SBrgy. Prosperidad, San Carlos City, Neg. Occ.Pano-lan E/SBrgy. Prosperidad, San Carlos City, Neg. Occ.Pano-lan E/SBrgy. Prosperidad, San Carlos City, Neg. Occ.Prosperidad E/SBrgy. Prosperidad, San Carlos City, Neg. Occ.Pano-lan E/SBrgy. Prosperidad, San Carlos City, Neg. Occ.San Jose E/SBrgy. Oucadalupe, San Carlos City, Neg. Occ. <t< td=""><td>Ramon Magsaysay Elementary School</td><td>Azcona St., San Carlos City, Neg. Occ.</td></t<>	Ramon Magsaysay Elementary School	Azcona St., San Carlos City, Neg. Occ.			
Camaniangan E/SBrgy. Rizal, San Carlos City, Neg. Occ.Don Juan E/SBrgy. Punao, San Carlos City, Neg. Occ.Ermita E/SBrgy. Ermita, San Carlos City, Neg. Occ.Greenville E/SBrgy. Rizal, San Carlos City, Neg. Occ.Maragoos E/SBrgy. Rizal, San Carlos City, Neg. Occ.Maragoos E/SBrgy. Rizal, San Carlos City, Neg. Occ.Nabataan E/SBrgy. Rizal, San Carlos City, Neg. Occ.Nabataan E/SBrgy. Rizal, San Carlos City, Neg. Occ.Nabataan E/SBrgy. Rizal, San Carlos City, Neg. Occ.Nataban E/SBrgy. Rizal, San Carlos City, Neg. Occ.Nataban E/SBrgy. Rizal, San Carlos City, Neg. Occ.San Juan E/SBrgy. Rizal, San Carlos City, Neg. Occ.San Juan E/SBrgy. Rizal, San Carlos City, Neg. Occ.SoFAzcona St., San Carlos City, Neg. Occ.Katiclan E/SBrgy. Rizal, San Carlos City, Neg. Occ.CVGSMSYlagan St., San Carlos City, Neg. Occ.Cabugan E/SBrgy. Guadalupe, San Carlos City, Neg. Occ.Gigalaman E/SBrgy. Guadalupe, San Carlos City, Neg. Occ.Guadalupe E/SBrgy. Prosperidad, San Carlos City, Neg. Occ.Panolan E/SBrgy. Prosperidad, San Carlos City, Neg. Occ.Panolan E/SBrgy. Prosperidad, San Carlos City, Neg. Occ.San Juan E/SBrgy. Prosperidad, San Carlos City, Neg. Occ.Guadalupe E/SBrgy. Prosperidad, San Carlos City, Neg. Occ.Panolan E/SBrgy. Prosperidad, San Carlos City, Neg. Occ.Panolan E/SBrgy. Prosperidad, San Carlos City, Neg. Occ.Panolan E/SBrgy. Prosperidad, San Carl	Ansulag E/S	Brgy. Rizal, San Carlos City, Neg. Occ.			
Don Juan E/SBrgy. Punao, San Carlos City, Neg. Occ.Ermita E/SBrgy. Ermita, San Carlos City, Neg. Occ.Greenville E/SBrgy. Rizal, San Carlos City, Neg. Occ.Maragoos E/SBrgy. Nataban, San Carlos City, Neg. Occ.Medina E/SBrgy. Rizal, San Carlos City, Neg. Occ.Nabataan E/SBrgy. Rizal, San Carlos City, Neg. Occ.Nabataan E/SBrgy. Rizal, San Carlos City, Neg. Occ.Nabataan E/SBrgy. Rizal, San Carlos City, Neg. Occ.Nataban E/SBrgy. Rizal, San Carlos City, Neg. Occ.Nataban E/SBrgy. Rizal, San Carlos City, Neg. Occ.San Juan E/SBrgy. Rizal, San Carlos City, Neg. Occ.SoftAzcona St., San Carlos City, Neg. Occ.SoftAzcona St., San Carlos City, Neg. Occ.SoftBrgy. Rizal, San Carlos City, Neg. Occ.Column E/SBrgy. Rizal, San Carlos City, Neg. Occ.SoftAzcona St., San Carlos City, Neg. Occ.Column E/SBrgy. Guadalupe, San Carlos City, Neg. Occ.Gigalaman E/SBrgy. Guadalupe, San Carlos City, Neg. Occ.Guadalupe E/SBrgy. Prosperidad, San Carlos City, Neg. Occ.Handalogo E/SBrgy. Prosperidad, San Carlos City, Neg. Occ.Pano-olan E/SBrgy. Prosperidad, San Carlos City, Neg. Occ.Pino-olan E/SBrgy. Prosperidad, San Carlos City, Neg. Occ.San Jose E/SBrgy. Prosperidad, San Carlos City, Neg. Occ.San Jose E/SBrgy. Prosperidad, San Carlos City, Neg. Occ.Pano-olan E/SBrgy. Prosperidad, San Carlos City, Neg. Occ.Pano-olan E/SBrgy. Prosperidad, San Carlos City, Neg. O	Binone E/S	Brgy. Nataban, San Carlos City, Neg.Occ			
Ermita E/SBrgy. Ermita, San Carlos City, Neg. Occ.Greenville E/SBrgy. Rizal, San Carlos City, Neg. Occ.Maragoos E/SBrgy. Nataban, San Carlos City, Neg. Occ.Medina E/SBrgy. Rizal, San Carlos City, Neg. Occ.Nabataan E/SBrgy. Rizal, San Carlos City, Neg. Occ.Nabataan E/SBrgy. Rizal, San Carlos City, Neg. Occ.Nabataan ExtensionBrgy. Rizal, San Carlos City, Neg. Occ.Nataban E/SBrgy. Nataban, San Carlos City, Neg. Occ.Rizal E/SBrgy. Nataban, San Carlos City, Neg. Occ.San Juan E/SBrgy. Rizal, San Carlos City, Neg. Occ.SOFAzcona St., San Carlos City, Neg. Occ.SOFBrgy. Rizal, San Carlos City, Neg. Occ.CVGSMSYlagan St., San Carlos City, Neg. Occ.Gigalaman E/SBrgy. Guadalupe, San Carlos City, Neg. Occ.Gigalaman E/SBrgy. Guadalupe, San Carlos City, Neg. Occ.Guadalupe E/SBrgy. Guadalupe, San Carlos City, Neg. Occ.Pano-olan E/SBrgy. Prosperidad, San Carlos City, Neg. Occ.Prosperidad E/SBrgy. Prosperidad, San Carlos City, Neg. Occ.San Jose E/SBrgy. Guadalupe, San Carlos City, Neg. Occ.San Jose E/SBrgy. Guadalupe, San Carlos City, Neg. Occ.San Jose E/SBrgy. Guadalupe, San Carlos City, Neg. Occ.Balabag E/SBrgy. Quezon, San Carlos City, Neg.	Camaniangan E/S	Brgy. Rizal, San Carlos City, Neg. Occ.			
Greenville E/SBrgy. Rizal, San Carlos City, Neg. Occ.Maragoos E/SBrgy. Nataban, San Carlos City, Neg. Occ.Medina E/SBrgy. Rizal, San Carlos City, Neg. Occ.Nabataan E/SBrgy. Rizal, San Carlos City, Neg. Occ.Nabataan ExtensionBrgy. Rizal, San Carlos City, Neg. Occ.Nataban E/SBrgy. Rizal, San Carlos City, Neg. Occ.Nataban E/SBrgy. Rizal, San Carlos City, Neg. Occ.Rizal E/SBrgy. Nataban, San Carlos City, Neg. Occ.San Juan E/SBrgy. San Juan, Sipaway, SCC, Neg. OccSOFAzcona St., San Carlos City, Neg. Occ.Katiclan E/SBrgy. Rizal, San Carlos City, Neg. Occ.SOFAzcona St., San Carlos City, Neg. Occ.CVGSMSYlagan St., San Carlos City, Neg. Occ.Gigalaman E/SBrgy. Guadalupe, San Carlos City, Neg. Occ.Gigalaman E/SBrgy. Guadalupe, San Carlos City, Neg. Occ.Guadalupe E/SBrgy. Guadalupe, San Carlos City, Neg. Occ.Handalago E/SBrgy. Prosperidad, San Carlos City, Neg. Occ.Pano-olan E/SBrgy. Prosperidad, San Carlos City, Neg. Occ.Punod E/SBrgy. Guadalupe, San Carlos City, Neg. Occ.San Jose E/SBrgy. Guadalupe, San Carlos City, Neg. Occ.Tal-ot E/SBrgy. Guadalupe, San Carlos City, Neg. Occ.Balabag E/SBrgy. Quezon, San Carlos City, Neg. Occ. </td <td>Don Juan E/S</td> <td>Brgy. Punao, San Carlos City, Neg. Occ.</td>	Don Juan E/S	Brgy. Punao, San Carlos City, Neg. Occ.			
Maragoos E/SBrgy. Nataban, San Carlos City, Neg. Occ.Medina E/SBrgy. Rizal, San Carlos City, Neg. Occ.Nabataan E/SBrgy. Rizal, San Carlos City, Neg. Occ.Nabataan ExtensionBrgy. Rizal, San Carlos City, Neg. Occ.Nataban E/SBrgy. Nataban, San Carlos City, Neg. Occ.Rizal E/SBrgy. Nataban, San Carlos City, Neg. Occ.San Juan E/SBrgy. Rizal, San Carlos City, Neg. Occ.SoFAzcona St., San Carlos City, Neg. Occ.SoFBrgy. Rizal, San Carlos City, Neg. Occ.SoFSan Carlos City, Neg. Occ.SoFSan Carlos City, Neg. Occ.SoFBrgy. Rizal, San Carlos City, Neg. Occ.CVGSMSYlagan St., San Carlos City, Neg. Occ.Gigalaman E/SBrgy. Guadalupe, San Carlos City, Neg. Occ.Guadalupe E/SBrgy. Guadalupe, San Carlos City, Neg. Occ.Handalago E/SBrgy. Guadalupe, San Carlos City, Neg. Occ.Pano-olan E/SBrgy. Guadalupe, San Carlos City, Neg. Occ.Prosperidad E/SBrgy. Prosperidad, San Carlos City, Neg. Occ.Punod E/SBrgy. Guadalupe, San Carlos City, Neg. Occ.San Jose E/SBrgy. Guadalupe, San Carlos City, Neg. Occ.Tal-ot E/SBrgy. Guadalupe, San Carlos City, Neg. Occ.Balabag E/SBrgy. Quezon, San C	Ermita E/S	Brgy. Ermita, San Carlos City, Neg. Occ.			
Medina E/SBrgy. Rizal, San Carlos City, Neg. Occ.Nabataan E/SBrgy. Rizal, San Carlos City, Neg. Occ.Nabataan ExtensionBrgy. Rizal, San Carlos City, Neg. Occ.Nataban E/SBrgy. Nataban, San Carlos City, Neg. Occ.Rizal E/SBrgy. Nataban, San Carlos City, Neg. Occ.San Juan E/SBrgy. San Juan, Sipaway, SCC, Neg. Occ.SoFAzcona St., San Carlos City, Neg. Occ.Katiclan E/SBrgy. Rizal, San Carlos City, Neg. Occ.CVGSMSYlagan St., San Carlos City, Neg. Occ.Cabugan E/SBrgy. Guadalupe, San Carlos City, Neg. Occ.Gigalaman E/SBrgy. Guadalupe, San Carlos City, Neg. Occ.Guadalupe E/SBrgy. Guadalupe, San Carlos City, Neg. Occ.Handago E/SBrgy. Ouadalupe, San Carlos City, Neg. Occ.Pano-olan E/SBrgy. Prosperidad, San Carlos City, Neg. Occ.Ponolar E/SBrgy. Prosperidad, San Carlos City, Neg. Occ.Pano-olan E/SBrgy. Prosperidad, San Carlos City, Neg. Occ.Pano-olan E/SBrgy. Prosperidad, San Carlos City, Neg. Occ.San Jose E/SBrgy. Prosperidad, San Carlos City, Neg. Occ.Tal-ot E/SBrgy. Oucadalupe, San Carlos City, Neg. Occ.Balabag E/SBrgy. Quezon, San Carlos City, Neg. Occ.Codcod E/SBrgy. Ocdcod, San Carlos City, Neg. Occ.	Greenville E/S	Brgy. Rizal, San Carlos City, Neg. Occ.			
Nabataan E/SBrgy. Rizal, San Carlos City, Neg. Occ.Nabataan ExtensionBrgy. Rizal, San Carlos City, Neg. Occ.Nataban E/SBrgy. Nataban, San Carlos City, Neg. Occ.Rizal E/SBrgy. Rizal, San Carlos City, Neg. Occ.San Juan E/SBrgy. San Juan, Sipaway, SCC, Neg. Occ.SoFAzcona St., San Carlos City, Neg. Occ.Katiclan E/SBrgy. Rizal, San Carlos City, Neg. Occ.CVGSMSVlagan St., San Carlos City, Neg. Occ.Codugan E/SBrgy. Guadalupe, San Carlos City, Neg. Occ.Gigalaman E/SBrgy. Guadalupe, San Carlos City, Neg. Occ.Guadalupe E/SBrgy. Guadalupe, San Carlos City, Neg. Occ.Handalago E/SBrgy. Oucadalupe, San Carlos City, Neg. Occ.Pano-olan E/SBrgy. Prosperidad, San Carlos City, Neg. Occ.Ponode E/SBrgy. Prosperidad, San Carlos City, Neg. Occ.San Jose E/SBrgy. Prosperidad, San Carlos City, Neg. Occ.Tal-ot E/SBrgy. Oucadalupe, San Carlos City, Neg. Occ.Balabag E/SBrgy. Quezon, San Carlos City, Neg. Occ.Codcod E/SBrgy. Quezon, San Carlos City, Neg. Occ.	Maragoos E/S	Brgy. Nataban, San Carlos City, Neg. Occ.			
Nabataan ExtensionBrgy. Rizal, San Carlos City, Neg. Occ.Nataban E/SBrgy. Nataban, San Carlos City, Neg. Occ.Rizal E/SBrgy. Rizal, San Carlos City, Neg. Occ.San Juan E/SBrgy. San Juan, Sipaway, SCC, Neg. Occ.SOFAzcona St., San Carlos City, Neg. Occ.Katiclan E/SBrgy. Rizal, San Carlos City, Neg. Occ.District IICVGSMSCVGSMSYlagan St., San Carlos City, Neg. Occ.Gigalaman E/SBrgy. Guadalupe, San Carlos City, Neg. Occ.Gigalaman E/SBrgy. Guadalupe, San Carlos City, Neg. Occ.Guadalupe E/SBrgy. Guadalupe, San Carlos City, Neg. Occ.Handalago E/SBrgy. Guadalupe, San Carlos City, Neg. Occ.Pano-olan E/SBrgy. Guadalupe, San Carlos City, Neg. Occ.Pano-olan E/SBrgy. Prosperidad, San Carlos City, Neg. Occ.Pano-olan E/SBrgy. Prosperidad, San Carlos City, Neg. Occ.Pano-olan E/SBrgy. Prosperidad, San Carlos City, Neg. Occ.Piosperidad E/SBrgy. Prosperidad, San Carlos City, Neg. Occ.Punod E/SBrgy. Guadalupe, San Carlos City, Neg. Occ.San Jose E/SBrgy. Guadalupe, San Carlos City, Neg. Occ.Tal-ot E/SBrgy. Guadalupe, San Carlos City, Neg. Occ.Balabag E/SBrgy. Quezon, San Carlos City, Neg. Occ.Balabag E/SBrgy. Quezon, San Carlos City, Neg. Occ.Burlad E/SBrgy. Quezon, San Carlos City, Neg. Occ.Burlad E/SBrgy. Quezon, San Carlos City, Neg. Occ.Balabag E/SBrgy. Quezon, San Carlos City, Neg. Occ.Balabag E/SBrgy. Quezon, San Carlos City, Neg. Occ. </td <td>Medina E/S</td> <td>Brgy. Rizal, San Carlos City, Neg. Occ.</td>	Medina E/S	Brgy. Rizal, San Carlos City, Neg. Occ.			
Nataban E/SBrgy. Nataban, San Carlos City, Neg. Occ.Rizal E/SBrgy. Rizal, San Carlos City, Neg. Occ.San Juan E/SBrgy. San Juan, Sipaway, SCC, Neg. OccSOFAzcona St., San Carlos City, Neg. Occ.Katiclan E/SBrgy. Rizal, San Carlos City, Neg. Occ.District IICVGSMSVlagan St., San Carlos City, Neg. Occ.Gigalaman E/SBrgy. Guadalupe, San Carlos City, Neg. Occ.Gigalaman E/SBrgy. Guadalupe, San Carlos City, Neg. Occ.Guadalupe E/SBrgy. Guadalupe, San Carlos City, Neg. Occ.Handalago E/SBrgy. Guadalupe, San Carlos City, Neg. Occ.Pano-olan E/SBrgy. Guadalupe, San Carlos City, Neg. Occ.Posperidad E/SBrgy. Prosperidad, San Carlos City, Neg. Occ.Punod E/SBrgy. Prosperidad, San Carlos City, Neg. Occ.Punod E/SBrgy. Prosperidad, San Carlos City, Neg. Occ.San Jose E/SBrgy. Guadalupe, San Carlos City, Neg. Occ.Tal-ot E/SBrgy. Guadalupe, San Carlos City, Neg. Occ.Balabag E/SBrgy. Prosperidad, San Carlos City, Neg. Occ.Balabag E/SBrgy. Quezon, San Carlos City, Neg. Occ.Balabag E/SBrgy. Quezon, San Carlos City, Neg. Occ.Burlad E/SBrgy. Quezon, San Carlos City, Neg. Occ.Balabag E/SBrgy. Quezon, San Carlos City, Neg. Occ.Balabag E/SBrgy. Quezon, San Carlos City, Neg. Occ.Cabagtasan E/SBrgy. Codcod, San Carlos City, Neg. Occ.Codcod E/SBrgy. Codcod, San Carlos City, Neg. Occ.	Nabataan E/S	Brgy. Rizal, San Carlos City, Neg. Occ.			
Rizal E/SBrgy. Rizal, San Carlos City, Neg. Occ.San Juan E/SBrgy. San Juan, Sipaway, SCC, Neg. Occ.SOFAzcona St., San Carlos City, Neg. Occ.Katiclan E/SBrgy. Rizal, San Carlos City, Neg. Occ.District IICVGSMSYlagan St., San Carlos City, Neg. Occ.Gaugan E/SBrgy. Guadalupe, San Carlos City, Neg. Occ.Gigalaman E/SBrgy. Guadalupe, San Carlos City, Neg. Occ.Guadalupe E/SBrgy. Guadalupe, San Carlos City, Neg. Occ.Handalago E/SBrgy. Guadalupe, San Carlos City, Neg. Occ.Pano-olan E/SBrgy. Guadalupe, San Carlos City, Neg. Occ.Pano-olan E/SBrgy. Prosperidad, San Carlos City, Neg. Occ.Pano-olan E/SBrgy. Prosperidad, San Carlos City, Neg. Occ.Punod E/SBrgy. Prosperidad, San Carlos City, Neg. Occ.San Jose E/SBrgy. Guadalupe, San Carlos City, Neg. Occ.Tal-ot E/SBrgy. Guadalupe, San Carlos City, Neg. Occ.Tuburan E/SBrgy. Prosperidad, San Carlos City, Neg. Occ.Balabag E/SBrgy. Quezon, San Carlos City, Neg. Occ.Balabag E/SBrgy. Quezon, San Carlos City, Neg. Occ.Burlad E/SBrgy. Quezon, San Carlos City, Neg. Occ.Bodio E/SBrgy. Quezon, San Carlos City, Neg. Occ.Burlad E/SBrgy. Quezon, San Carlos City, Neg. Occ.Codcod E/SBrgy. Codcod, San Carlos City, Neg. Occ.	Nabataan Extension	Brgy. Rizal, San Carlos City, Neg. Occ.			
San Juan E/SBrgy. San Juan, Sipaway, SCC, Neg. Occ.SOFAzcona St., San Carlos City, Neg. Occ.Katiclan E/SBrgy. Rizal, San Carlos City, Neg. Occ.District IICVGSMSYlagan St., San Carlos City, Neg. Occ.Cabugan E/SBrgy. Guadalupe, San Carlos City, Neg. Occ.Gigalaman E/SBrgy. Guadalupe, San Carlos City, Neg. Occ.Guadalupe E/SBrgy. Guadalupe, San Carlos City, Neg. Occ.Handalago E/SBrgy. Guadalupe, San Carlos City, Neg. Occ.Pano-olan E/SBrgy. Prosperidad, San Carlos City, Neg. Occ.Punod E/SBrgy. Prosperidad, San Carlos City, Neg. Occ.Punod E/SBrgy. Prosperidad, San Carlos City, Neg. Occ.San Jose E/SBrgy. Guadalupe, San Carlos City, Neg. Occ.Tal-ot E/SBrgy. Guadalupe, San Carlos City, Neg. Occ.Tuburan E/SBrgy. Guadalupe, San Carlos City, Neg. Occ.Balabag E/SBrgy. Quezon, San Carlos City, Neg. Occ.Balabag E/SBrgy. Quezon, San Carlos City, Neg. Occ.Burlad E/SBrgy. Quezon, San Carlos City, Neg. Occ.Codcod E/SBrgy. Quezon, San Carlos City, Neg. Occ.Codcod E/SBrgy. Codcod, San Carlos City, Neg. Occ.	Nataban E/S	Brgy. Nataban, San Carlos City, Neg. Occ.			
SOFAzcona St., San Carlos City, Neg. Occ.Katiclan E/SBrgy. Rizal, San Carlos City, Neg. Occ.District IICVGSMSYlagan St., San Carlos City, Neg. Occ.Cabugan E/SBrgy. Guadalupe, San Carlos City, Neg. Occ.Gigalaman E/SBrgy. Guadalupe, San Carlos City, Neg. Occ.Guadalupe E/SBrgy. Guadalupe, San Carlos City, Neg. Occ.Handalago E/SBrgy. Prosperidad, San Carlos City, Neg. Occ.Pano-olan E/SBrgy. Prosperidad, San Carlos City, Neg. Occ.Punod E/SBrgy. Prosperidad, San Carlos City, Neg. Occ.Punod E/SBrgy. Prosperidad, San Carlos City, Neg. Occ.Soft E/SBrgy. Prosperidad, San Carlos City, Neg. Occ.Punod E/SBrgy. Prosperidad, San Carlos City, Neg. Occ.Soft E/SBrgy. Guadalupe, San Carlos City, Neg. Occ.Soft E/SBrgy. Prosperidad, San Carlos City, Neg. Occ.Tuburan E/SBrgy. Guadalupe, San Carlos City, Neg. Occ.District IIISCMCIESScMCIESS. Carmona St., San Carlos City, Neg. Occ.Balabag E/SBrgy. Quezon, San Carlos City, Neg. Occ.Burlad E/SBrgy. Quezon, San Carlos City, Neg. Occ.Burlad E/SBrgy. Quezon, San Carlos City, Neg. Occ.Cabagtasan E/SBrgy. Codcod, San Carlos City, Neg. Occ.Codcod E/SBrgy. Codcod, San Carlos City, Neg. Occ.	Rizal E/S	Brgy. Rizal, San Carlos City, Neg. Occ.			
Katiclan E/SBrgy. Rizal, San Carlos City, Neg. Occ.District IICVGSMSYlagan St., San Carlos City, Neg. Occ.Cabugan E/SBrgy. Guadalupe, San Carlos City, Neg. Occ.Gigalaman E/SBrgy. Guadalupe, San Carlos City, Neg. Occ.Guadalupe E/SBrgy. Guadalupe, San Carlos City, Neg. Occ.Handalago E/SBrgy. Prosperidad, San Carlos City, Neg. Occ.Pano-olan E/SBrgy. Prosperidad, San Carlos City, Neg. Occ.Prosperidad E/SBrgy. Prosperidad, San Carlos City, Neg. Occ.Punod E/SBrgy. Prosperidad, San Carlos City, Neg. Occ.San Jose E/SBrgy. Guadalupe, San Carlos City, Neg. Occ.Tal-ot E/SBrgy. Guadalupe, San Carlos City, Neg. Occ.Tuburan E/SBrgy. Prosperidad, San Carlos City, Neg. Occ.Balabag E/SBrgy. Prosperidad, San Carlos City, Neg. Occ.Balabag E/SBrgy. Quezon, San Carlos City, Neg. Occ.Burlad E/SBrgy. Quezon, San Carlos City, Neg. Occ.Burlad E/SBrgy. Quezon, San Carlos City, Neg. Occ.Burlad E/SBrgy. Quezon, San Carlos City, Neg. Occ.Codcod E/SBrgy. Codcod, San Carlos City, Neg. Occ.	San Juan E/S	Brgy. San Juan, Sipaway, SCC, Neg. Occ			
District IICVGSMSYlagan St., San Carlos City, Neg. Occ.Cabugan E/SBrgy. Guadalupe, San Carlos City, Neg. Occ.Gigalaman E/SBrgy. Guadalupe, San Carlos City, Neg. Occ.Guadalupe E/SBrgy. Guadalupe, San Carlos City, Neg. Occ.Handalago E/SBrgy. Guadalupe, San Carlos City, Neg. Occ.Pano-olan E/SBrgy. Prosperidad, San Carlos City, Neg. Occ.Prosperidad E/SBrgy. Prosperidad, San Carlos City, Neg. Occ.Punod E/SBrgy. Prosperidad, San Carlos City, Neg. Occ.San Jose E/SBrgy. Guadalupe, San Carlos City, Neg. Occ.Tal-ot E/SBrgy. Guadalupe, San Carlos City, Neg. Occ.Tuburan E/SBrgy. Prosperidad, San Carlos City, Neg. Occ.Balabag E/SBrgy. Prosperidad, San Carlos City, Neg. Occ.Balabag E/SBrgy. Quezon, San Carlos City, Neg. Occ.Burlad E/SBrgy. Codcod, San Carlos City, Neg. Occ.Burlad E/SBrgy. Codcod, San Carlos City, Neg. Occ.Burlad E/SBrgy. Codcod, San Carlos City, Neg. Occ.Codcod E/SBrgy. Codcod, San Carlos City, Neg. Occ.	SOF	Azcona St., San Carlos City, Neg. Occ.			
CVGSMSYlagan St., San Carlos City, Neg. Occ.Cabugan E/SBrgy. Guadalupe, San Carlos City, Neg. Occ.Gigalaman E/SBrgy. Guadalupe, San Carlos City, Neg. Occ.Guadalupe E/SBrgy. Guadalupe, San Carlos City, Neg. Occ.Handalago E/SBrgy. Prosperidad, San Carlos City, Neg. Occ.Pano-olan E/SBrgy. Guadalupe, San Carlos City, Neg. Occ.Prosperidad E/SBrgy. Prosperidad, San Carlos City, Neg. Occ.Punod E/SBrgy. Prosperidad, San Carlos City, Neg. Occ.San Jose E/SBrgy. Ouadalupe, San Carlos City, Neg. Occ.Tal-ot E/SBrgy. Guadalupe, San Carlos City, Neg. Occ.Tuburan E/SBrgy. Guadalupe, San Carlos City, Neg. Occ.Balabag E/SBrgy. Prosperidad, San Carlos City, Neg. Occ.Balabag E/SBrgy. Quezon, San Carlos City, Neg. Occ.Burlad E/SBrgy. Codcod, San Carlos City, Neg. Occ.Burlad E/SBrgy. Codcod, San Carlos City, Neg. Occ.Codcod E/SBrgy. Codcod, San Carlos City, Neg. Occ.	Katiclan E/S	Brgy. Rizal, San Carlos City, Neg. Occ.			
Cabugan E/SBrgy. Guadalupe, San Carlos City, Neg. Occ.Gigalaman E/SBrgy. Guadalupe, San Carlos City, Neg. Occ.Guadalupe E/SBrgy. Guadalupe, San Carlos City, Neg. Occ.Handalago E/SBrgy. Prosperidad, San Carlos City, Neg. Occ.Pano-olan E/SBrgy. Guadalupe, San Carlos City, Neg. Occ.Punod E/SBrgy. Prosperidad, San Carlos City, Neg. Occ.Punot E/SBrgy. Prosperidad, San Carlos City, Neg. Occ.San Jose E/SBrgy. Prosperidad, San Carlos City, Neg. Occ.Tal-ot E/SBrgy. Guadalupe, San Carlos City, Neg. Occ.Tal-ot E/SBrgy. Guadalupe, San Carlos City, Neg. Occ.Tuburan E/SBrgy. Rosperidad, San Carlos City, Neg. Occ.Balabag E/SS. Carmona St., San Carlos City, Neg. Occ.Bedio E/SBrgy. Quezon, San Carlos City, Neg. Occ.Burlad E/SBrgy. Codcod, San Carlos City, Neg. Occ.Cabagtasan E/SBrgy. Codcod, San Carlos City, Neg. Occ.	District II				
Gigalaman E/SBrgy. Guadalupe, San Carlos City, Neg. Occ.Guadalupe E/SBrgy. Guadalupe, San Carlos City, Neg. Occ.Handalago E/SBrgy. Prosperidad, San Carlos City, Neg. Occ.Pano-olan E/SBrgy. Guadalupe, San Carlos City, Neg. Occ.Prosperidad E/SBrgy. Prosperidad, San Carlos City, Neg. Occ.Punod E/SBrgy. Prosperidad, San Carlos City, Neg. Occ.San Jose E/SBrgy. Guadalupe, San Carlos City, Neg. Occ.Tal-ot E/SBrgy. Guadalupe, San Carlos City, Neg. Occ.Tal-ot E/SBrgy. Guadalupe, San Carlos City, Neg. Occ.Tuburan E/SBrgy. Guadalupe, San Carlos City, Neg. Occ.District IIISCMCIESScMCIESS. Carmona St., San Carlos City, Neg. Occ.Balabag E/SBrgy. Quezon, San Carlos City, Neg. Occ.Burlad E/SBrgy. Quezon, San Carlos City, Neg. Occ.Codcod E/SBrgy. Codcod, San Carlos City, Neg. Occ.	CVGSMS	Ylagan St., San Carlos City, Neg. Occ.			
Guadalupe E/SBrgy. Guadalupe, San Carlos City, Neg. Occ.Handalago E/SBrgy. Prosperidad, San Carlos City, Neg. Occ.Pano-olan E/SBrgy. Guadalupe, San Carlos City, Neg. Occ.Prosperidad E/SBrgy. Prosperidad, San Carlos City, Neg. Occ.Punod E/SBrgy. Prosperidad, San Carlos City, Neg. Occ.San Jose E/SBrgy. Guadalupe, San Carlos City, Neg. Occ.Tal-ot E/SBrgy. Guadalupe, San Carlos City, Neg. Occ.Tuburan E/SBrgy. Guadalupe, San Carlos City, Neg. Occ.Tuburan E/SBrgy. Prosperidad, San Carlos City, Neg. Occ.Balabag E/SBrgy. Quezon, San Carlos City, Neg. Occ.Bedio E/SBrgy. Quezon, San Carlos City, Neg. Occ.Burlad E/SBrgy. Codcod, San Carlos City, Neg. Occ.Burlad E/SBrgy. Codcod, San Carlos City, Neg. Occ.Burlad E/SBrgy. Codcod, San Carlos City, Neg. Occ.Codcod E/SBrgy. Codcod, San Carlos City, Neg. Occ.	Cabugan E/S	Brgy. Guadalupe, San Carlos City, Neg. Occ.			
Handalago E/SBrgy. Prosperidad, San Carlos City, Neg. Occ.Pano-olan E/SBrgy. Guadalupe, San Carlos City, Neg. Occ.Prosperidad E/SBrgy. Prosperidad, San Carlos City, Neg. Occ.Punod E/SBrgy. Prosperidad, San Carlos City, Neg. Occ.San Jose E/SBrgy. Guadalupe, San Carlos City, Neg. Occ.Tal-ot E/SBrgy. Guadalupe, San Carlos City, Neg. Occ.Tuburan E/SBrgy. Prosperidad, San Carlos City, Neg. Occ.District IIISCMCIESSedio E/SBrgy. Quezon, San Carlos City, Neg. Occ.Bedio E/SBrgy. Quezon, San Carlos City, Neg. Occ.Burlad E/SBrgy. Codcod, San Carlos City, Neg. Occ.Cabagtasan E/SBrgy. Codcod, San Carlos City, Neg. Occ.Codcod E/SBrgy. Codcod, San Carlos City, Neg. Occ.	Gigalaman E/S	Brgy. Guadalupe, San Carlos City, Neg. Occ.			
Pano-olan E/SBrgy. Guadalupe, San Carlos City, Neg. Occ.Prosperidad E/SBrgy. Prosperidad, San Carlos City, Neg. Occ.Punod E/SBrgy. Prosperidad, San Carlos City, Neg. Occ.San Jose E/SBrgy. Guadalupe, San Carlos City, Neg. Occ.Tal-ot E/SBrgy. Guadalupe, San Carlos City, Neg. Occ.Tuburan E/SBrgy. Prosperidad, San Carlos City, Neg. Occ.District IIISCMCIESS. Carmona St., San Carlos City, Neg. Occ.Balabag E/SBrgy. Quezon, San Carlos City, Neg. Occ.Burlad E/SBrgy. Quezon, San Carlos City, Neg. Occ.Cabagtasan E/SBrgy. Codcod, San Carlos City, Neg. Occ.Codcod E/SBrgy. Codcod, San Carlos City, Neg. Occ.	Guadalupe E/S	Brgy. Guadalupe, San Carlos City, Neg. Occ.			
Prosperidad E/SBrgy. Prosperidad, San Carlos City, Neg. Occ.Punod E/SBrgy. Prosperidad, San Carlos City, Neg. Occ.San Jose E/SBrgy. Guadalupe, San Carlos City, Neg. Occ.Tal-ot E/SBrgy. Guadalupe, San Carlos City, Neg. Occ.Tuburan E/SBrgy. Prosperidad, San Carlos City, Neg. Occ.District IIISCMCIESS. Carmona St., San Carlos City, Neg. Occ.Balabag E/SBrgy. Quezon, San Carlos City, Neg. Occ.Bedio E/SBrgy. Quezon, San Carlos City, Neg. Occ.Burlad E/SBrgy. Quezon, San Carlos City, Neg. Occ.Codcod E/SBrgy. Codcod, San Carlos City, Neg. Occ.	Handalago E/S	Brgy. Prosperidad, San Carlos City, Neg. Occ.			
Punod E/SBrgy. Prosperidad, San Carlos City, Neg. Occ.San Jose E/SBrgy. Guadalupe, San Carlos City, Neg. Occ.Tal-ot E/SBrgy. Guadalupe, San Carlos City, Neg. Occ.Tuburan E/SBrgy. Prosperidad, San Carlos City, Neg. Occ.District IIISCMCIESS. Carmona St., San Carlos City, Neg. Occ.Balabag E/SBrgy. Quezon, San Carlos City, Neg. Occ.Bedio E/SBrgy. Quezon, San Carlos City, Neg. Occ.Burlad E/SBrgy. Quezon, San Carlos City, Neg. Occ.Cabagtasan E/SBrgy. Codcod, San Carlos City, Neg. Occ.Codcod E/SBrgy. Codcod, San Carlos City, Neg. Occ.	Pano-olan E/S	Brgy. Guadalupe, San Carlos City, Neg. Occ.			
San Jose E/SBrgy. Guadalupe, San Carlos City, Neg. Occ.Tal-ot E/SBrgy. Guadalupe, San Carlos City, Neg. Occ.Tuburan E/SBrgy. Prosperidad, San Carlos City, Neg. Occ.District IIISCMCIESS. Carmona St., San Carlos City, Neg. Occ.Balabag E/SBrgy. Quezon, San Carlos City, Neg. Occ.Bedio E/SBrgy. Quezon, San Carlos City, Neg. Occ.Burlad E/SBrgy. Quezon, San Carlos City, Neg. Occ.Cabagtasan E/SBrgy. Codcod, San Carlos City, Neg. Occ.	Prosperidad E/S	Brgy. Prosperidad, San Carlos City, Neg. Occ.			
Tal-ot E/SBrgy. Guadalupe, San Carlos City, Neg. Occ.Tuburan E/SBrgy. Prosperidad, San Carlos City, Neg. Occ.District IIISCMCIESS. Carmona St., San Carlos City, Neg. Occ.Balabag E/SBrgy. Quezon, San Carlos City, Neg. Occ.Bedio E/SBrgy. Quezon, San Carlos City, Neg. Occ.Burlad E/SBrgy. Quezon, San Carlos City, Neg. Occ.Cabagtasan E/SBrgy. Quezon, San Carlos City, Neg. Occ.Codcod E/SBrgy. Codcod, San Carlos City, Neg. Occ.	Punod E/S	Brgy. Prosperidad, San Carlos City, Neg. Occ.			
Tuburan E/SBrgy. Prosperidad, San Carlos City, Neg. Occ.District IIISCMCIESS. Carmona St., San Carlos City, Neg. Occ.Balabag E/SBrgy. Quezon, San Carlos City, Neg. Occ.Bedio E/SBrgy. Quezon, San Carlos City, Neg. Occ.Burlad E/SBrgy. Quezon, San Carlos City, Neg. Occ.Cabagtasan E/SBrgy. Codcod, San Carlos City, Neg. Occ.Codcod E/SBrgy. Codcod, San Carlos City, Neg. Occ.	San Jose E/S	Brgy. Guadalupe, San Carlos City, Neg. Occ.			
District IIISCMCIESS. Carmona St., San Carlos City, Neg. Occ.Balabag E/SBrgy. Quezon, San Carlos City, Neg. Occ.Bedio E/SBrgy. Quezon, San Carlos City, Neg. Occ.Burlad E/SBrgy. Quezon, San Carlos City, Neg. Occ.Cabagtasan E/SBrgy. Codcod, San Carlos City, Neg. Occ.Codcod E/SBrgy. Codcod, San Carlos City, Neg. Occ.	Tal-ot E/S	Brgy. Guadalupe, San Carlos City, Neg. Occ.			
SCMCIESS. Carmona St., San Carlos City, Neg. Occ.Balabag E/SBrgy. Quezon, San Carlos City, Neg. Occ.Bedio E/SBrgy. Quezon, San Carlos City, Neg. Occ.Burlad E/SBrgy. Quezon, San Carlos City, Neg. Occ.Cabagtasan E/SBrgy. Codcod, San Carlos City, Neg. Occ.Codcod E/SBrgy. Codcod, San Carlos City, Neg. Occ.	Tuburan E/S	Brgy. Prosperidad, San Carlos City, Neg. Occ.			
Balabag E/SBrgy. Quezon, San Carlos City, Neg. Occ.Bedio E/SBrgy. Quezon, San Carlos City, Neg. Occ.Burlad E/SBrgy. Quezon, San Carlos City, Neg. Occ.Cabagtasan E/SBrgy. Codcod, San Carlos City, Neg. Occ.Codcod E/SBrgy. Codcod, San Carlos City, Neg. Occ.	Distr	ict III			
Bedio E/SBrgy. Quezon, San Carlos City, Neg. Occ.Burlad E/SBrgy. Quezon, San Carlos City, Neg. Occ.Cabagtasan E/SBrgy. Codcod, San Carlos City, Neg. Occ.Codcod E/SBrgy. Codcod, San Carlos City, Neg. Occ.	SCMCIES	S. Carmona St., San Carlos City, Neg. Occ.			
Burlad E/SBrgy. Quezon, San Carlos City, Neg. Occ.Cabagtasan E/SBrgy. Codcod, San Carlos City, Neg. Occ.Codcod E/SBrgy. Codcod, San Carlos City, Neg. Occ.	Balabag E/S	Brgy. Quezon, San Carlos City, Neg. Occ.			
Cabagtasan E/SBrgy. Codcod, San Carlos City, Neg. Occ.Codcod E/SBrgy. Codcod, San Carlos City, Neg. Occ.	Bedio E/S	Brgy. Quezon, San Carlos City, Neg. Occ.			
Codcod E/S Brgy. Codcod, San Carlos City, Neg. Occ.	Burlad E/S	Brgy. Quezon, San Carlos City, Neg. Occ.			
	Cabagtasan E/S	Brgy. Codcod, San Carlos City, Neg. Occ.			
Doña Florentina E/S Brgy. I, San Carlos City, Neg. Occ.	Codcod E/S	Brgy. Codcod, San Carlos City, Neg. Occ.			
	Doña Florentina E/S	Brgy. I, San Carlos City, Neg. Occ.			
Habuyo E/S Brgy. Quezon, San Carlos City, Neg. Occ.	Habuyo E/S	Brgy. Quezon, San Carlos City, Neg. Occ.			
Igmamatay E/S Brgy. Codcod, San Carlos City, Neg. Occ.	Igmamatay E/S	Brgy. Codcod, San Carlos City, Neg. Occ.			
Lagha E/S (Main) Brgy. Quezon, San Carlos City, Neg. Occ.	Lagha E/S (Main)	Brgy. Quezon, San Carlos City, Neg. Occ.			
Lagha E/S (Extension)Brgy. Quezon, San Carlos City, Neg. Occ.	Lagha E/S (Extension)	Brgy. Quezon, San Carlos City, Neg. Occ.			

TABLE 4.19: NAME AND LOCATION OF SCHOOLS PER DISTRICT

Maglunod E/S	Brgy. Quezon, San Carlos City, Neg. Occ.
Napudlan E/S	Brgy. Quezon, San Carlos City, Neg. Occ.
Natuyay E/S	Brgy. Codcod, San Carlos City, Neg. Occ.
Iliranan E/S	Brgy. Codcod, San Carlos City, Neg. Occ.
Pinamantawan E/S	Brgy. Quezon, San Carlos City, Neg. Occ.
Quezon E/S	Brgy Quezon, San Carlos City, Neg. Occ.
Distr	ict IV
Andres Bonifacio Central School	Campo Siete, Brgy. V, San Carlos City, Neg. Occ.
Bairan E/S	Brgy. Buluangan, San Carlos City, Neg. Occ.
Hunob E/S	Brgy. Buluangan, San Carlos City, Neg. Occ.
Katingal-an E/S	Brgy. Buluangan, San Carlos City, Neg. Occ.
Lamesa E/S	Brgy. Buluangan, San Carlos City, Neg. Occ.
Mabatao E/S	Brgy. Buluangan, San Carlos City, Neg. Occ.
Trozo E/S	Brgy. Buluangan, San Carlos City, Neg. Occ.
Distr	ict V
Tandang Sora E/S	Broce St., San Carlos City, Neg. Occ.
Bagonbon E/S	Brgy. Bagonbon, San Carlos City, Neg. Occ.
Cabunao E/S	Brgy. Palampas, San Carlos City, Neg. Occ.
Mag-amihan E/S	Brgy. Punao, San Carlos City, Neg. Occ.
Malindog E/S	Brgy. Palampas, San Carlos City, Neg. Occ.
Pagbatangan E/S	Brgy. Bagonbon, San Carlos City, Neg. Occ.
Palampas E/S	Brgy. Palampas, San Carlos City, Neg. Occ.
Talave E/S	Brgy. Punao, San Carlos City, Neg. Occ.
Pani-agan E/S	Brgy. Palampas, San Carlos City, Neg. Occ.

Source: DepEd, Division of San Carlos City

There are four (4) private elementary schools in San Carlos City. The names and locations of each of these are shown on the following table.

TABLE 4.20: NAME AND LOCATION OF PRIVATE ELEMENTARY SCHOOLS

School Name	Location
Private El	ementary
Colegio de Sta. Rita	St. Vincent Subd., San Carlos City, Neg. Occ.
Daisy's ABC School Foundation	Ylagan St., San Carlos City, Neg. Occ.
United Church of Christ of the Philippines	Broce St., San Carlos City, Neg. Occ.
7th Day Adventist	Brgy. Quezon, San Carlos City, Neg. Occ.

Source: DepEd, Division of San Carlos City

There are five (5) public secondary schools in the City. The names and locations of each are shown on the table below.

School Name	Location
Public Se	econdary
Bagonbon NHS	Brgy. Bagonbon, San Carlos City, Neg. Occ.
Don Carlos Ledesma NHS	Brgy. Buluangan, San Carlos City, Neg. Occ.
Julio Ledesma NHS	Brgy. II, San Carlos City, Neg. Occ.
Quezon NHS	Brgy. Quezon, San Carlos City, Neg. Occ.
Sipaway NHS	Brgy. San Juan, Sipaway, San Carlos City,
	Neg. Occ.

TABLE 4.21: NAMES AND LOCATION OF PUBLIC SECONDARY SCHOOLS

Source: DepEd, Division of San Carlos City

There are six (6) private high schools in the City, some details of which are shown on the following table.

School Name	Location
Private Se	econdary
Central Negros College	S. Carmona St., San Carlos City, Neg. Occ.
Colegio de Sta. Rita	St. Vincent Subd., San Carlos City, Neg. Occ.
Colegio de Sto. Tomas Recoletos	Azcona St., San Carlos City, Neg. Occ
Tañon College	Ylagan St., San Carlos City, Neg. Occ
Our Lady of Peace Mission School	Brgy. Prosperidad, San Carlos City, Neg. Occ
Our Lady of the Mountains School	Brgy. Codcod, San Carlos City, Neg. Occ.

TABLE 4.22: NAMES AND LOCATION OF PRIVATE SECONDARY SCHOOLS

Source: DepEd, Division of San Carlos City

Other Educational Statistics

The following tables present the number of enrolled students in public and private elementary and secondary schools from school year 2008 – 2009 to school year 2011 – 2012.

	School Year						
Level/ Location/ Name	2008-2009	2009-2010	2010-2011	2011-2012			
Public Elementary							
District I	5,416	5,376	5,355	5,589			
District II	3,617	3,611	3,554	3,801			
District III	5,434	5,352	5,297	5,282			
District IV	2,506	2,546	2,501	2,542			
District V	4,101	4,180	4,173	4,492			
Division Total	21,074	21,065	20,880	21,706			
Public Secondary							
Bagonbon NHS	428	419	394	405			
Don Carlos Ledesma NHS	1,409	1,311	1,271	1,283			
Julio Ledesma NHS	2,301	2,511	2,582	2,678			
Quezon NHS	1,031	902	943	1,051			

TABLE 4.23: TOTAL ENROLMENT IN PUBLIC ELEMENTARY & SECONDARY SCHOOLS(SY 2008 - 2009 to 2011 - 2012)

Sipaway NHS	417	368	356	317
Division Total	5,586	5,511	5,546	5,734

Source: DepEd, Division of San Carlos City

TABLE 4.24 TOTAL ENROLLMENT IN PRIVATE ELEMENTARY & SECONDARY SCHOOLS(SY 2008 - 2009 to 2011 - 2012)

		Schoo	ol Year	
Level/ Name	2008- 2009	2009- 2010	2010- 2011	2011- 2012
Private Elementary				
Colegio de Sta. Rita	222	208	204	205
Daisy's ABC School Foundation	150	156	151	145
Division Total	372	364	355	350
Private Secondary				
Central Negros College	740	563	457	430
Colegio de Sta. Rita	258	251	238	238
Colegio de Sto. Tomas	590	582	614	641
Tañon College	572	563	554	531
Our Lady of Peace Mission School	420	406	350	401
Our Lady of the Mountains School	-	194	273	352
Division Total	2,580	2,559	2,486	2,593

Source: DepEd, Division of San Carlos City

The following table presents the number of students who enrolled in the City's public and tertiary schools from school year 2009 – 2010 to 2011 – 2012.

TABLE 4.25: TOTAL ENROLLMENT IN PUBLIC & PRIVATE TERTIARY SCHOOLS(SY 2009 - 2010 to 2011 - 2012)

	SCHOOL YEAR						
Type of School/ Name	2009-2010	2010-2011	2011-2012				
Public Tertiary							
Central Philippine State University (Formerly Negros State College of Agriculture)	55	40	Not available				
Division Total	55	40					
Private Tertiary							
Colegio de Sta. Rita	504	577	604				
Tañon College	607	713	804				
Central Negros College	834	1011	1143				
Division Total	1,945	2,301	2,551				

Source: DepEd, Division of San Carlos City

The following table presents the number of teachers and classrooms in the City's elementary and secondary schools from 2010 to 2012.

TABLE 4.26: NUMBER OF TEACHERS AND CLASSROOMS

T 1 (0)		YEAR							
Teachers/ Classrooms	2010	2011	2012						
Number of Teachers (Elementary)	706	711	722						
Number of Teachers (Secondary)	123	129	140						
Number of Rooms (Elementary)	712	723	723						
Number of Rooms (Secondary)	119	118	118						

Source: DepEd, Division of San Carlos City

4.1.1 HOUSING

Housing Situation

Latest housing data from the National Statistics Office (NSO) indicate that there were about 23,721 housing units in the City. A great majority of these (96%) are of the single house (detached) type. Information on the number of housing units by type of building are presented in the table below.

TABLE 4.27. NOMBER OF HOUSING UNITS, BT THE OF BOILDING								
Type of Housing Unit	Number of Housing Units	Share to total						
Single House	22,778	96.02%						
Duplex	370	1.56%						
Multi-Unit Residential	288	1.21%						
Other Residential Unit	3	0.01%						
Not Reported	282	1.19%						
Total	23,721	100.00%						

TABLE 4.27: NUMBER OF HOUSING UNITS, BY TYPE OF BUILDING

Source: National Statistics Office

In terms of tenure status, most houses occupy lots with the consent of the lot owner and without paying any rent. About a fourth of the number of lots were owned/ being amortized by the house owners. Data on the tenure status of the lot occupied by houses are shown in the table below.

Status	Number	Share to total
Owned / Being Amortized	6,289	26.27%
Rented	1,939	8.10%
Rent-free with Consent	12,682	52.97%
Rent-free without Consent	1,867	7.80%
Not Reported	1,164	4.86%
Total	23,941	100.00%

TABLE 4.28: TENURE STATUS OF THE LOT OCCUPIED

Source: National Statistics Office

There are four open market residential subdivisions in the City. These are located in Barangays Palampas and II. The following table presents information on the location, area and number of lots of each of these subdivisions.

Nome	Location	Area	Number of Lots
Name	(Brgy.)	(Has.)	Number of Lots
South Villa Subdivision I	Palampas	0.8875	80
South Villa Subdivision II-B	Palampas	9.4814	289
South Villa Subdivision III-A	Palampas	10.1639	208
San Julio Subdivision	II	35.3871	575
Total		55.9199	1,152

TABLE 4.29: OPEN MARKET RESIDENTIAL SUBDIVISIONS (2013)

Source: San Carlos Integrated Housing Authority

There are five low cost economic housing developments in the City with an aggregate land area of about 55 hectares. Assuming that 70% of this area for residential use and with a total of 1,726 lots, the average lot size per house is estimated to be 223 sq.m. The following table presents information on the City's low cost economic housing developments.

Location Area Number of Lots Name (Brgy.) (Has.) Teacher's Subdivision Two 10.7731 399 Don Juan Subdivision Two 8.0000 179 Two 27.9475 923 Margarita Village 125 **Rovirigh Heights** Palampas 1.7500 V Citi Homes 6.4830 100 TOTAL 54.9536 1,726

TABLE 4.30: LOW COST ECONOMIC HOUSING (2013)

Source: San Carlos Integrated Housing Authority

There are 13 low cost socialized housing projects in the City all of which are located at City Proper and vicinity. The average lot size in these projects is about 146 sq.m. The table below presents some information on these projects.

News	Location	Area	Number of Late
Name	(Brgy.)	(Has.)	Number of Lots
Greenville Subdivision	Rizal	14.8742	339
St. Rita Homes	Palampas	1.7857	51
New Town Subdivision	I	2.7509	329
St. John Subdivision	I.	2.7804	93
Tibuco Relocation Site	l.	3.7751	183
St. Vincent Subdivision	I	1.1812	359
St. Charles Subdivision	I.	16.5147	107
Caballero Subdivision	Ш	14.3049	205
Mansfield Subdivision	П	2.3142	
Molave Subdivision	I	4.5177	166
Villarante Village	I	1.4534	382
Homelot Program	Rizal	14.4283	1,622

TABLE 4.31: LOW COST SOCIALIZED HOUSING (2013)

Fatima Village (Phase I, III, IV)			
For Government Employees			
Villa Consuelo Subdivision	Rizal	1.7500	106
TOTAL		82.4307	3,942

Source: San Carlos Integrated Housing Authority

A map showing the residential subdivisions in the City is shown as Figure 4.3.

Access to basic facilities

Most (93%) households have access to improved or safe water supply. About 39% of these are served by Level III (piped to water taps in houses) water. Most of these are located in City Proper. Households served by Level II (piped water in communal taps) represent about 46% of the total. The following table presents information on the sources of drinking water of households.

Name of BHS	No. of	Househ	old W/ Access	to Improved or	Safe Water
	Households	Level I	Level II	Level III	Total
1	2330	173	0	2135	2308
Ш	1259	144	0	1057	1201
Ш	746	65	0	655	720
IV	198	0	0	189	1177
V	928	215	0	687	902
VI	1195	200	0	977	1177
Bagonbon	1173	0	947	176	1123
Buluangan	1554	638	938	1	1577
Trozo	1147	383	560	0	943
Codcod	1504	71	1095	174	1340
Cabagtasan	1210	0	1039	0	1039
Guadalupe	1977	1325	374	0	1699
Cabugan	474	83	346	0	429
Nataban	619	0	478	0	478
Maragoos	327	0	401	0	401
Palampas	1431	0	1357	5	1362
Cabunao	548	0	506	0	506
Prosperidad	660	0	523	0	523
Agbulod	517	0	394	0	394
Punao	970	0	566	329	895
Mag-amihan	444	66	282	68	416
Quezon	1690	35	480	700	1575
Maglunod	977	184	568	171	923
Rizal Proper	556	0	513	4	517
Rizal Caticlan	985	289	543	69	901
Rizal Alger	2084	88	0	1835	1923
San Juan, Sipaway	626	0	0	590	590
Ermita, Sipaway	456	0	0	456	456
Total	28,585	3,959	12,270	10,278	26,507

TABLE 4.32: SOURCES OF DRINKING WATER

Establishment	No. of Tourist Filipino Nationality	Foreign Nationality	Total
1.Whispering Palm	924	590	1514
2.A & C Pension House	583	19	602
3.Carmel's Inn	1310	73	1383
4.Coco Grove Inn	1623	241	1864
5.Consuelo Community Center	1439	5	1444
6.Dragon Inn	1744	85	1829
7.Lola Nitangs	2831	35	2866
8.Matahari Inn	1970	121	2091
9.Mom's Small Hotel & Restaurant	2196	44	2240
10.SC Pension	3181	55	3236
11.Skyland Hotel	3817	98	3915
12.YM Hotel	2350	61	2411
13.FB Travellers Inn	2435	97	2532
14.Yoyong	225	96	321
Total	26628	1620	28248

Region: <u>VI</u>

<u>FY 2013</u>

(Month, Year)

Table 4.34 REPORT ON THE REGIONAL DISTRIBUTION OF TRAVELERS

City/Municipality: Province:	SAN CARI		<u>AL</u>												
COUNTRY OF RESIDENCE	JAN	FEB	MAR	APRIL	MAY	JUNE	JULY	AUG	SEPT	ОСТ	NOV	DEC	FY2013	OVERALL	TOTAL
PHILIPPINE RESIDENTS															
FILIPINO NATIONALITY	2244	2086	2478	2878	3049	2674	2561	2249	2056	2404	1957	1075			27711
FOREIGN NATIONALITY	16	12	17	18	0	0	140	76	151	67	199	38			734
TOTAL PHILIPPINE RESIDENTS	2260	2098	2495	2896	3049	2674	2701	2325	2207	2471	2156	1113			28445
NON-PHILIPPINE RESIDENTS															
ASIA															
ASEAN															
BRUNEI	0	0	0	0	0	1	1	0	2	0	-	0		4	4
CAMBODIA	0	0	0	0	0	0		0	3	0		0		7	7
INDONESIA	4	1	2	1	1	3	9	7	6	1				39	39
LAOS	0	0	0	0	0	0	2	0	5	0				9	ç
MALAYSIA	1	1	0	0	3	1	3	2	3	0	-	0		22	22
MYANMAR	0	0	0	0	0	0		0	2	1	1	0		5	5
SINGAPORE	1	0	0	2	0	0	3	10	2	0	1	1		20	20
THAILAND	0	1	1	0	0	0	3	6	4	1	0	0		16	16
VIETNAM	0	0	0	0	0	0	0	0	6	2		-		8	8
SUB-TOTAL	6	3	3	3	4	5	25	25	33	5	16	2			130
EAST ASIA															
CHINA	1	2	1	2	12	4	-	5	0	2				43	43
HONGKONG	0	3	0	0	0	0		5	2	4			 	35	35
JAPAN	4	15	8	11	7	7		2	2	3				65	65
KOREA	2	4	10	8	36	26	1	7	3	3		2		106	106
TAIWAN	0	0	0	0	0	0	4	0	3	0	-	0		7	/
SUB-TOTAL	7	24	19	21	55	37	12	19	10	12	27	13			256
SOUTH ASIA	-	_		_	_	_	_			_	_	-			~
BANGLADESH	0	0	0	0	0	0		0	4	0				6	6
INDIA	0	3	0	2	0	0	3	9	0	4	2	-		23	23
IRAN	0	0	0	0	0	0	2	0	1	1	3		 	10	10
NEPAL	0	0	0	0	0	0	0	0	5	1	0	-		6	6
PAKISTAN	0	0	0	0	0	0	1	0	2	0	1	0		4	4

SRI LANKA	0	0	0	0	1	0	5	0	2	0	1	0		9	9
SUB-TOTAL	0	3	0	2	1	0	11	9	14	6	9	3			58
MIDDLE EAST															
BAHRAIN	0	0	0	0	0	0	0	0	0	0	0	0		0	0
EGYPT	0	0	0	0	0	0	0	0	4	0	3	0		7	7
ISRAEL	0	0	0	0	0	0	0	0	5	0	5	5		15	15
JORDAN	0	0	0	0	0	0	2	0	4	1	2	0		9	9
KUWAIT	0	0	0	0	0	0	7	0	4	0	1	0		12	12
SAUDI ARABIA	0	0	0	0	0	0	5	6	1	1	5	2		20	20
UNITED ARAB EMIRATES	0	0	0	0	0	0	1	0	4	1	0	0		6	6
SUB-TOTAL	0	0	0	0	0	0	11	6	22	3	16	7			65
COUNTRY OF RESIDENCE	JAN	FEB	MAR	APRIL	MAY	JUNE	JULY	AUG	SEPT	ОСТ	NOV	DEC			
AMERICA															
NORTH AMERICA															
CANADA	12	17	4	3	0	3	3	9	2	3	1	1		58	58
MEXICO	0	0	0	0	0	0	2	5	2	1	8	8		26	26
USA	33	22	33	17	31	30	4	22	5	11	9	1		218	218
SUB-TOTAL	45	39	37	20	31	33	9	36	7	18	22	14			311
SOUTH AM ERICA															
ARGENTINA	0	0	0	0	0	0	1	0	3	0	2	2		8	8
BRAZIL	2	0	0	0	0	0	4	3	1	2	0	0		12	12
COLOMBIA	0	0	0	0	0	0	4	0	3	0	8	0		15	15
PERU	0	0	0	0	0	0	4	0	4	2	0	0		10	10
VENEZUELA	0	0	0	0	0	0	1	0	2	0	0	0		3	3
SUB-TOTAL	2	0	0	0	0	0	14	3	13	4	10	2			48
EUROPE															
WESTERN EUROPE															
AUSTRIA	4	7	0	4	2	2	0	0	0	0	1	1		8	21
BELGIUM	0	1	3	0	1	2	1	1	2	2	4	4		12	21
FRANCE	7	6	8	1	4		3	2	1	3	0	0		15	37
GERMANY	22	33	30	24	19		3	14	0	3	3	3		10	161
LUXEMBOURG	0	0	0	0	0		1	0	0	0	0	0		3	1
NETHERLANDS	1	2	0	1	0	0	1	5	3	1	5	0		19	19
SWITZERLAND	9	4	2	1	0	1	4	0	6	0	0	0		27	27
SUB-TOTAL	43	53	43	31	26	14	13	22	12	9	13	8			287

NORTHERN EUROPE															
DENM ARK	6	3	1	0	0	0	0	0	0	0	0	C		10	10
FINLAND	1	2	0	0	1	1	3	1	1	0	0	C		10	10
IRELAND	0	0	3	0	0	0	2	0	2	0	2	C		9	9
NORWAY	14	8	2	4	0	8	2	5	1	0	3	3		50	50
SWEDEN	3	3	0	4	1	0	2	4	3	1	0	C		21	21
UNITED KINGDOM	5	1	0	0	6	4	3	4	0	0	0	C		23	23
SUB-TOTAL	29	17	6	8	8	13	12	14	7	1	5	3			123
SOUTHERN EUROPE															
GREECE	0	7	0	0	0	0	2	0	0	0	0	C		9	9
ITALY	4	1	0	0	0	0	0	8	1	0	0	C		14	14
PORTUGAL	0	0	0	0	0	0	5	0	2	0	0	C		7	7
SPAIN	6	1	2	2	0	0	1	0	3	0	2	C		17	17
UNION OF SERBIA AND MONTENEGRO	0	0	0	0	0	0	1	0	1	0	0	C		2	2
SUB-TOTAL	10	9	2	2	0	0	9	8	7	0	2	C			49
EASTERN EUROPE															
COMMONWEALTH OF INDEPENDENT STATES	0	0	0	0	0	0	0	0	0	0	0	C		0	0
POLAND	0	2	0	0	0	0	6	0	2	2	0	C		12	12
RUSSIA	0	0	0	0	0	0	2	0	0	0	2	C		4	4
SUB-TOTAL	0	2	0	0	0	0	8	0	2	2	2	C			16
AUSTRALASIA/PACIFIC															
AUSTRALIA	6	13	13	5	5	11	2	5	2	4	9	g		84	84
GUAM	2	0	0	0	0	0	1	0	0	0	0	C		3	3
NAURU	0	0	0	0	0	0	0	0	2	0	0	C		2	2
NEW ZEALAND	4	4	2	0	0	2	3	5	5	1	3	C		29	29
PAPUA NEW GUINEA	0	0	0	0	0	0	4	0	2	0	0	C		6	6
SUB-TOTAL	12	17	15	5	5	13	10	10	11	5	12	g			124

COUNTRY OF RESIDENCE	JAN	FEB	MAR	APRIL	MAY	JUNE	JULY	AUG	SEPT	ОСТ	NOV	DEC			
AFRICA															
NIGERIA	0	0	0	0	0	0	0	0	0	0	0	0		0	0
SOUTH AFRICA	0	0	0	0	0	0	1	0	1	0	0	0		2	2
SUB-TOTAL	0	0	0	0	0	0	1	0	1	0	0	0			2
OTHERS AND UNSPECIFIED	0	0	1	0	0	0	0	0	0	0	0	0			1
RESIDENCES	0	0	16	18	0	42	0	3	0	0	0	0			79
TOTAL NON-PHILIPPINE RESIDENTS	154	167	141	110	130	157	135	155	139	65	134	61			1548
OVERSEAS FILIPINOS*	20	2	36	0	0	0	0	5	0	0	0	0			63
GRAND TOTAL GUEST ARRIVALS	2434	2267	2672	3006	3179	2831	2836	2485	2346	2536	2290	1174			30056
Total Philippine Residents	2260	2098	2495	2896	3049	2674	2701	2325	2207	2471	2156	1113			28445
Total Non-Philippine Residents	154	167	141	110	130	157	135	155	139	65	134	61			1548
Total Overseas Filipinos	20	2	36	0	0	0	0	5	0	0	0	0			63
Total Guest with Unidentified Residence	0	0	0	0	0	0	0	0	0	0	0	0			

Region: <u>VI</u>

<u>FY 2014</u>

(Month, Year)

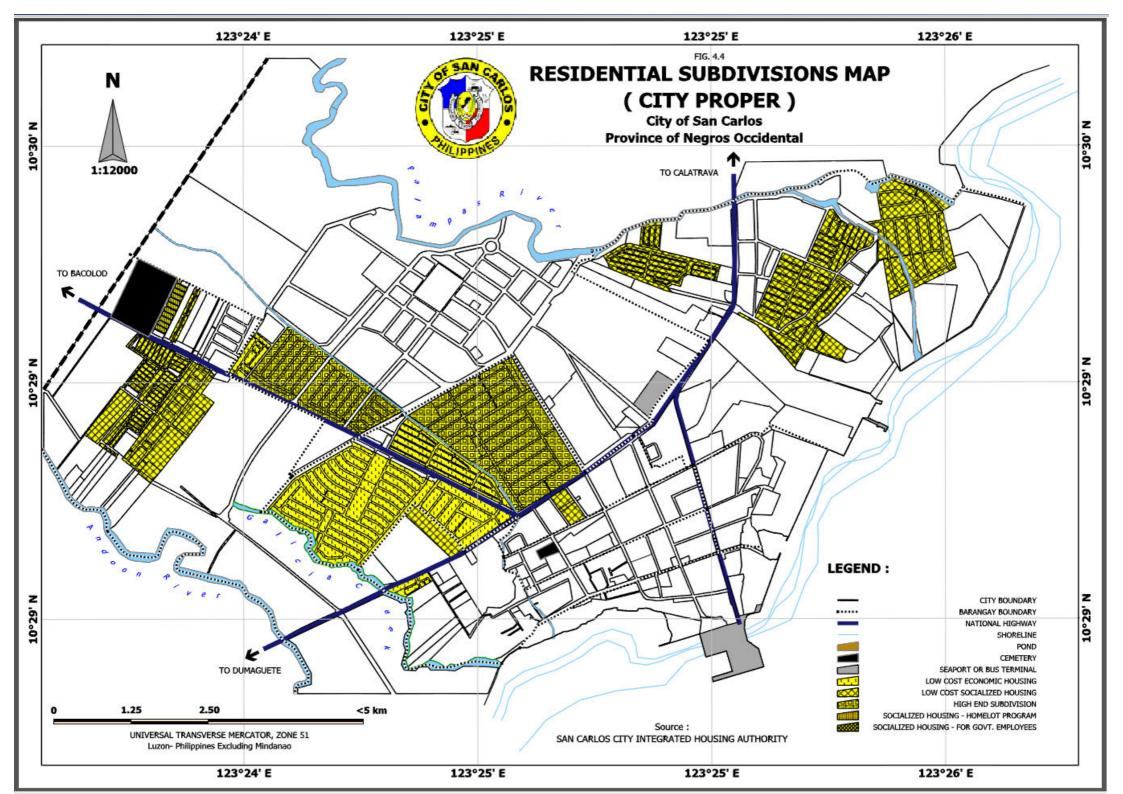
Table 4.35 REPORT ON THE REGIONAL DISTRIBUTION OF TRAVELERS

City/Municipality: Province:		RLOS CIT	_													
COUNTRY OF RESIDENCE	JAN	FEB	MAR	APR	MAY	JUN	JUL	AUG	SEPT	ОСТ	NOV	DEC		FY2013	OVERALL	TOTAL
PHILIPPINE RESIDENTS																
FILIPINO NATIONALITY	1864	1981	2578	2858	2371	2432	2140	2306	4243	2341	1671	924				2770
FOREIGN NATIONALITY																
TOTAL PHILIPPINE RESIDENTS	1864	1981	2578	2858	2371	2432	2140	2306	4243	2341	1671	924				2770
NON-PHILIPPINE RESIDENTS																
ASIA																
ASEAN																
BRUNEI																
CAMBODIA																
INDONESIA																
LAOS																
MALAYSIA																
MYANMAR																
SINGAPORE																
THAILAND																
VIETNAM																
SUB-TOTAL	0	0	0	0	0	0	0	0	0	0	0	0				
EAST ASIA																
CHINA																
HONGKONG																
JAPAN																
KOREA																
TAIWAN																
SUB-TOTAL	0	0	0	0	0	0	0	0	0	0	0	0				
SOUTH ASIA																
BANGLADESH																
INDIA														İ		
IRAN																
NEPAL														1		
PAKISTAN														1		
			1										1	I	1	1

SRI LANKA														0
SUB-TOTAL	0	0	0	0	0	0	0	0	0	0	0	0		0
MIDDLE EAST														
BAHRAIN														0
EGYPT														0
ISRAEL														0
JORDAN														0
KUWAIT														0
SAUDI ARABIA														0
UNITED ARAB EMIRATES														0
SUB-TOTAL	0	0	0	0	0	0	0	0	0	0	0	0		0
COUNTRY OF RESIDENCE														
AMERICA														
NORTH AMERICA														
CANADA														0
MEXICO														0
USA														0
SUB-TOTAL	0	0	0	0	0	0	0	0	0	0	0	0		0
			-		-									
SOUTH AMERICA														
														0
SOUTH AMERICA														0
SOUTH AMERICA ARGENTINA														0
SOUTH AMERICA ARGENTINA BRAZIL														0
SOUTH AMERICA ARGENTINA BRAZIL COLOMBIA														0
SOUTH AMERICA ARGENTINA BRAZIL COLOMBIA PERU	0	0	0	0	0	0	0	0	0	0	0	0		0
SOUTH AMERICA ARGENTINA BRAZIL COLOMBIA PERU VENEZUELA	0	0	0	0	0	0	0	0	0	0	0	0		0 0 0 0 0 0
SOUTH AMERICA ARGENTINA BRAZIL COLOMBIA PERU VENEZUELA SUB-TOTAL EUROPE	0	0	0	0	0	0	0	0	0	0	0	0		0
SOUTH AMERICA ARGENTINA BRAZIL COLOMBIA PERU VENEZUELA SUB-TOTAL EUROPE WESTERN EUROPE		0	0	0	0	0	0	0	0	0	0	0		0
SOUTH AMERICA ARGENTINA BRAZIL COLOMBIA PERU VENEZUELA SUB-TOTAL EUROPE WESTERN EUROPE AUSTRIA	0	0	0	0	0	0	0	0	0	0	0	0		0
SOUTH AMERICA ARGENTINA BRAZIL COLOMBIA PERU VENEZUELA SUB-TOTAL EUROPE WESTERN EUROPE AUSTRIA BELGIUM	0	0	0	0	0	0	0	0	0	0	0	0		
SOUTH AMERICA ARGENTINA BRAZIL COLOMBIA PERU VENEZUELA SUB-TOTAL EUROPE WESTERN EUROPE AUSTRIA	0	0	0	0	0	0	0	0	0	0	0	0		
SOUTH AMERICA ARGENTINA BRAZIL COLOMBIA PERU VENEZUELA SUB-TOTAL EUROPE WESTERN EUROPE AUSTRIA BELGIUM FRANCE GERMANY	0	0	0	0	0	0	0	0	0	0	0	0		
SOUTH AMERICA ARGENTINA BRAZIL COLOMBIA PERU VENEZUELA SUB-TOTAL EUROPE WESTERN EUROPE AUSTRIA BELGIUM FRANCE GERMANY LUXEMBOURG	0	0	0	0	0	0	0	0	0	0	0	0		
SOUTH AMERICA ARGENTINA BRAZIL COLOMBIA PERU VENEZUELA SUB-TOTAL EUROPE WESTERN EUROPE AUSTRIA BELGIUM FRANCE GERMANY	0	0	0	0	0	0	0	0	0	0	0	0		
SOUTH AM ERICA ARGENTINA BRAZIL COLOM BIA PERU VENEZUELA SUB-TOTAL EUROPE WESTERN EUROPE AUSTRIA BELGIUM FRANCE GERM ANY LUXEM BOURG	0	0	0	0	0	0	0	0	0	0	0	0		

NORTHERN EUROPE															
DENMARK															0
FINLAND															0
IRELAND															0
NORWAY															0
SWEDEN															0
UNITED KINGDOM															0
SUB-TOTAL	0	0	0	0	0	0	0	0	0	0	0	0			0
SOUTHERN EUROPE															
GREECE															0
ITALY															0
PORTUGAL															0
SPAIN															0
UNION OF SERBIA AND MONTENEGRO															0
SUB-TOTAL	0	0	0	0	0	0	0	0	0	0	0	0			0
EASTERN EUROPE															
COMMONWEALTH OF INDEPENDENT STATES															0
POLAND															0
RUSSIA															0
SUB-TOTAL	0	0	0	0	0	0	0	0	0	0	0	0			0
AUSTRALASIA/PACIFIC															
AUSTRALIA															0
GUAM															0
NAURU															0
NEW ZEALAND															0
PAPUA NEW GUINEA															0
SUB-TOTAL	0	0	0	0	0	0	0	0	0	0	0	0			0

COUNTRY OF RESIDENCE														
AFRICA														
NIGERIA														0
SOUTH AFRICA														0
SUB-TOTAL	0	0	0	0	0	0	0	0	0	0	0	0		0
OTHERS AND UNSPECIFIED														0
RESIDENCES	221	59	40	147	171	160	152	182	115	63	232	78		1620
TOTAL NON-PHILIPPINE RESIDENTS	221	59	40	147	171	160	152	182	115	63	232	78		1620
OVERSEAS FILIPINOS*														0
GRAND TOTAL GUEST ARRIVALS	2085	2040	2618	3005	2542	2592	2292	2488	4358	2404	1903	1002		<u>29329</u>
Total Philippine Residents	1864	1981	2578	2858	2371	2432	2140	2306	4243	2341	1671	924		
Total Non-Philippine Residents	221	59	40	147	171	160	152	182	115	63	232	78		
Total Overseas Filipinos	0	0	0	0	0	0	0	0	0	0	0	0		
Total Guest with Unidentified Residence														



Most households have access to electricity for lighting purposes. On the other hand, the common types of fuel used for cooking is LPG, kerosene stove, firewood and charcoal.

About 80% of households have sanitary toilets. Those who satisfactorily dispose their solid waste represent 84% of the total while 80% have access to complete basic sanitation facilities. Information on the types of garbage disposal practiced by HH is presented in the table below.

Name of BHS	No. Of Household	HH W/ Sanitary Toilet	HH w/ Satisfactory Disposal Of Solid Waste	HH w/ Complete Basic Sanitation Facilities
	2330	2298	2313	2295
II	1259	1106	1163	1106
III	746	586	686	653
IV	198	181	192	186
V	928	851	922	880
VI	1195	993	1139	1087
Bagonbon	1173	1034	1120	1095
Buluangan	1554	1238	1513	1481
Trozo	1147	882	908	881
Codcod	1504	1205	1072	965
Cabagtasan	1210	605	682	626
Guadalupe	1977	1699	1578	1542
Cabugan	474	365	397	365
Nataban	619	394	471	327
Maragoos	327	290	323	290
Palampas	1431	1138	1330	1225
Cabunao	548	282	247	210
Prosperidad	660	515	532	515
Agbulod	517	336	413	336
Punao	970	726	803	726
Mag-amihan	444	311	388	311
Quezon	1690	1416	1482	1413
Maglunod	977	686	590	564
Rizal Proper	556	377	454	377
Rizal Caticlan	985	818	838	818
Rizal Alger	2084	1864	1895	1864
San Juan, Sipaway	626	321	384	321
Ermita, Sipaway	456	281	291	281
Total	28,585	22,758	24,063	22,740

TABLE 4.33: TYPES OF GARBAGE DISPOSAL

4.1.1 RECREATION AND SPORTS FACILITIES

The Center Mall is a focal point of recreation in the City. Located in new Central Business District in Barangay Palampas, the Center Mall features wide landscaped boulevards and open spaces, Acacia Kiosks, and restaurants. With its wide open space, the Center Mall has become the usual venue of the City's various carnivals, agri-industrial fairs, and street parties. It is also a sports and recreation area with facilities for football, jogging, biking and tennis. It is also the center of night life in the City with its al fresco dining and restaurant areas. The People's Park, which was built from reclaimed land in the City Proper, is another major recreational center. Its facilities and amenities include a watchtower, freshwater swimming pool, children's playground, kiosks, gazebos, promenades, picnic areas, pavilions, outdoor café and miniatures of the City's main establishments. The park also affords a scenic view of Refugio Island.

Other recreational facilities in the City include, among others, multi-purpose covered courts, tennis court, boxing gyms and concrete pavements with basketball goals in the City. The following table shows the number and location of these by barangay.

Name of Barangay	Covered Court	Tennis Court	Boxing Gym	Concrete Pavement with Basketball Goal
1	1		1	
II	1			1
III	1			
V	1			
VI	1		1	
Bagonbon	1			
Buluangan	1			1
Codcod	1			7
Guadalupe	1			1
Nataban				3
Palampas		1		1
Prosperidad				3
Punao	1			
Quezon				7
Rizal Proper	1			3
San Juan, Sipaway				1
Total	11	1	2	28

TABLE 4.34: RECREATIONAL FACILIITIES BY BARANGAY

4.1.1 PROTECTIVE SERVICES

Peace and Order

The Philippine National Police (PNP) reported having 66 personnel in 2010. The police to population ratio during the same year was estimated at 1:2,023.

Crime volume in year 2010 reportedly totaled 40. This was a significant decline from the 106 recorded in year 2000. The use and possession of illegal drugs was the most common type of crime in 2010. Following the overall declining trend in crime volume, the nine cases recorded in 2010 was a significant improvement from the 23 recorded cases in 2000. The following table presents the type and number of crimes recorded in 2000 and 2010.

Year 20	00	Year 20	10
Туре	No.	Туре	No.
Murder	12	Murder	3
Homicide	8	Homicide	2
Theft	7	Theft	7
Rape	3	Rape	1

TABLE 4.35: TYPES AND NUMBER OF CRIMES (2000 & 2010)

Illegal Gambling	40	Illegal Gambling	4
Illegal Drugs	23	Illegal Drugs	9
Direct Assault	2	Direct Assault	2
PD 1866	2	PD 1866	4
Physical Injuries	5	PD 533	1
Robbery	1	Gun Ban	7
Arson	1		
Others	2		

Source: Philippine National Police

Fire safety

The Bureau of Fire Protection (BFP) reported having eight firefighting personnel in 2010. The BFP has four fire trucks, three fire pumps, three water tankers and one service vehicle. The fire station is owned by the City Government and is located at the City Proper.

There were 41 fires reported and two occasions where flood rescue were required in 2011. The BFP reported a response time of one minute after verification of a fire call.

Disaster Management

By virtue of the Executive Order No. 43 Series of 2011, the City Disaster Risk Reduction and Management Council was created pursuant to the provisions of the Philippine National Disaster Risk Reduction and Management Act of 2010, otherwise known as Republic Act 10121.

The Office of the City Mayor further issued Executive Order No. 58 Series of 2012 as it reorganized the Council to comply with the composition its membership as required in the Act. Subsequently, the City Disaster Risk Reduction and Management Office (DRRMO) was created through the issuance of Executive Order 58-A Series of 2012.

• Inventory of Facilities and Resources

The following table presents an inventory of the City's Disaster Management facilities and resources:

Facilities	Area /Station	Number	Status		
Disaster Operation Center/Base	Annex Building of City Hall	1	Php11 M has been		
			allotted by the city for		
			its construction		
Mobile Command Post 1	DRRMO		The existing DRRMO		
			Rescue vehicle		
Mobile Command Post 2	To be stationed at the	1	Php1.5 M has been		
	identified ICS Area		allotted by the Council		
			for procurement		
Evacuation Areas (Temporary	Barangay:				
Shelter)	1	2	Existing		
Multi-purpose courts/	2	2	Existing		
gymnasium/ Barangay Halls/	3	2	Existing		
Health Centers/ Day Care	4	1	Existing		
Centers (Primary Evacuation	5	1 Existing			
Area)	6	3	Existing		

TABLE 4.36: DISASTER MANAGEMENT FACILITIES AND RESOURCES (2012)

		-	- · · ·
	Rizal	1	Existing
	Punao	2	1 Existing & 1 Ongoing
	Palampas	3	Existing
	San Juan	3	Existing
	Ermita	3	Existing
	Bagonbon	1	Existing
	Nataban	3	Existing
	Guadalupe	3	Existing
	Prosperidad	3	Existing
	Quezon	1	Existing
	Codcod		_
		1	Existing
	Buluangan	<u>1</u>	Existing
	Total	36	
Public elementary & high			DepEd Schools that
schools (Secondary Evacuation	Spread all over 18 barangays	275 Rooms	can serve as
Area)			secondary evacuation
			area (can be utilized
			when long stay is
			needed while relief
			and rehabilitation is
			ongoing)
			However, subject to
			availability so as not
			to hamper school
			operations.
Private schools (Tertiary		5	Private schools within
Evacuation Area)			the City that can
,			accommodate the
			spill-over in Primary &
			Secondary Evacuation
			Areas
Descurres & Legistics			Areds
Resources & Logistics		Demonstration of	
Human Resource (Response		Personnel	
Units)			
Disaster Management	City Disaster Risk	20	Institutionalized &
(Natural Hazards) /EMR	Reduction &		Functional
	Management Office		
	(Local)		
Security-related	Philippine National	63	Institutionalized &
,	Police (Nat'l)		Functional
Fire/Conflagration	 Bureau of Fire 	5	Institutionalized &
Security-related	Protection (Nat'l)		Functional
Security-related	 AFP – Regional Mobile 	15	
	-	15	
Sea disasters	Group (Nat'l)	_	Functional
	Philippine Coast Guard	3	Institutionalized &
Sea disasters, oil spill	(Nat'l)		Functional
Epidemics	Task Force Bantay Dagat	8	Institutionalized &
Medical	City Health Office	78	Functional
Agricultural hazards	City Hospital	64	Institutionalized &
	City Agriculture	<u>26</u>	Functional
	Total	<u> </u>	Institutionalized &
			Functional
			Institutionalized 9
			Institutionalized &
		-	Functional
Volunteer Services	Paramedical : 3 Rescue	62	

	Groups		Accredited CSO
	Fire: 1 Volunteer Fire Brigade	<u>12</u>	
	Total	78	
Transportation	(Government-owned)		
	Trucks	6	
	Cars	5	
	Ambulance	3	
	Multi-purpose vans	8	
	Sea transport	2	
Communication (Early Warning	(Government-owned)		
System & Response Partners)	Radio base	3	Distributed among
	VHF Handheld Radios	32	response units
	(private radio stations)		
	103.7 FM Radyo Nation	1	All are DRRMC
	89.7 FM Bay Radio	1	members (operational and functional)
	(private telecom cell sites)		
	Globe	2	
	Sun	1	All are DRRMC
	Smart	2	members for Early Warning Systems
Food Supplies			
On initial stock			
Contingency			
Medicines			
On initial stock			
Contingency			
• Water			
Heavy Equipment			

Source: City Disaster Risk Reduction & Management Office (CDRRMO)

The following table presents information on the government's emergency response units.

TABLE 4.37: GOVERNMENT EMERGENCY RESPONSE UNITS (2012)

Unit	Address/Contact Information	Action Officer/Head
San Carlos City Disaster Risk	Office of the City Mayor	Hon. Gerardo P. Valmayor Jr.
Reduction and Management Council	2 nd Floor, City Hall Building	Chairman
	F.C. Ledesma Avenue	City Mayor
City Disaster Risk Reduction and	c/o CDRRMO Communication	Joe Recalex C. Alingasa Jr.
Management Office	Center	Executive Officer
	2 nd Floor, City Hall Building	Special Operations Officer II
San Carlos City Hospital	San Carlos City Hospital	Dr. Archilles Ponferrada
	Ylagan Street, San Carlos City	Chief-of-Hospital
Local Philippine National Police	San Carlos City Police Station	PSS Harold B. Tuzon
	Eugenio Antonio Avenue	Chief-of-Police
	San Carlos City	
Local Bureau of Fire Protection	San Carlos City Fire Station	SFO4 Jonathan P. Badel
	Bureau of Fire Protection	OIC – Fire Marshal
	Ylagan Street	
	San Carlos City	

Source: City Disaster Risk Reduction & Management Office (CDRRMO)